


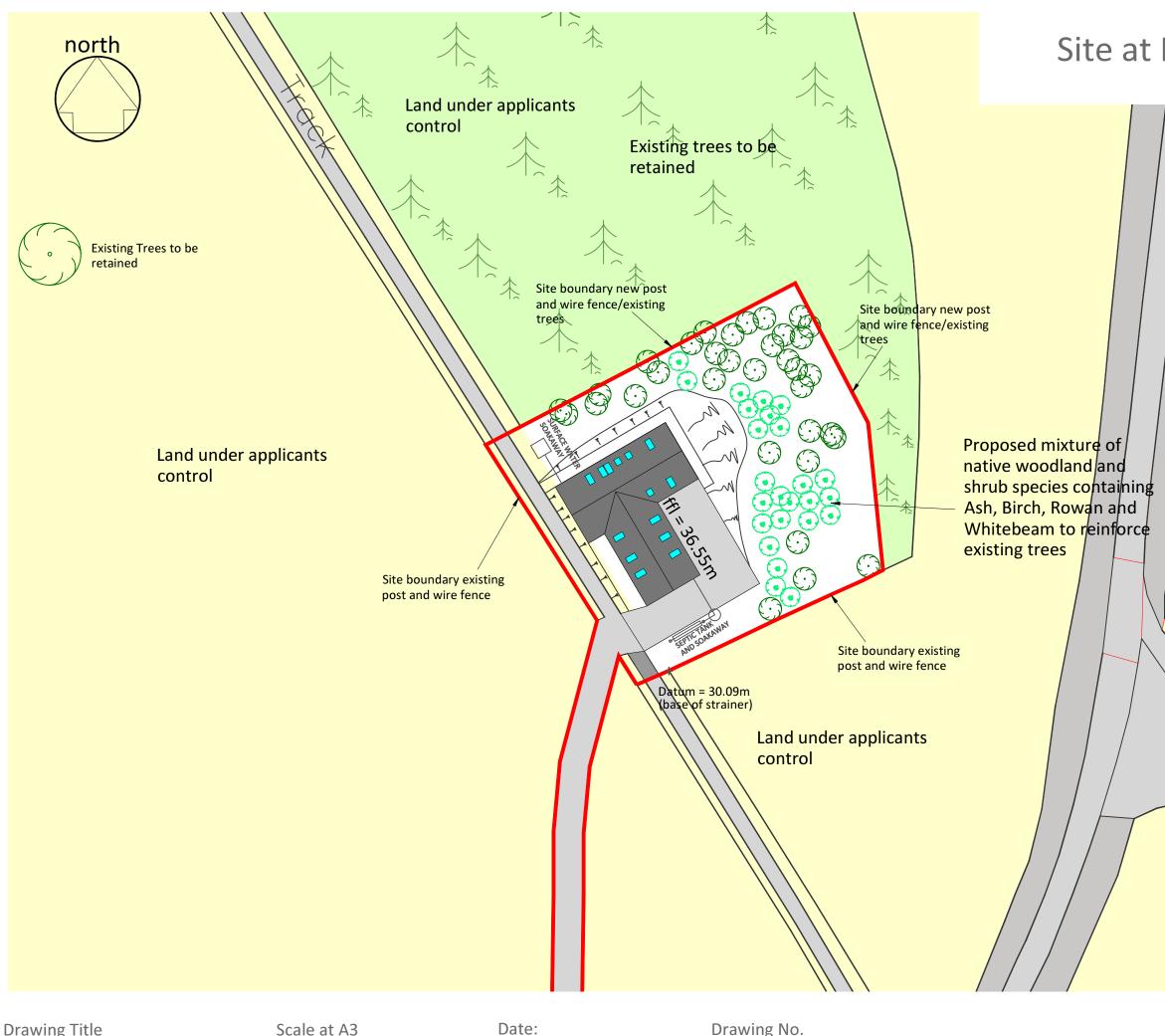
Drawing Title	Scale at A3	Date:	Drawing No.
block plan	1:2000	may 15	015/01306/02

### Site at Mayne Farm, Elgin



chartered planning, development and architectural consultants

T:01343 556644 E:enquiries@ggmail.co.uk



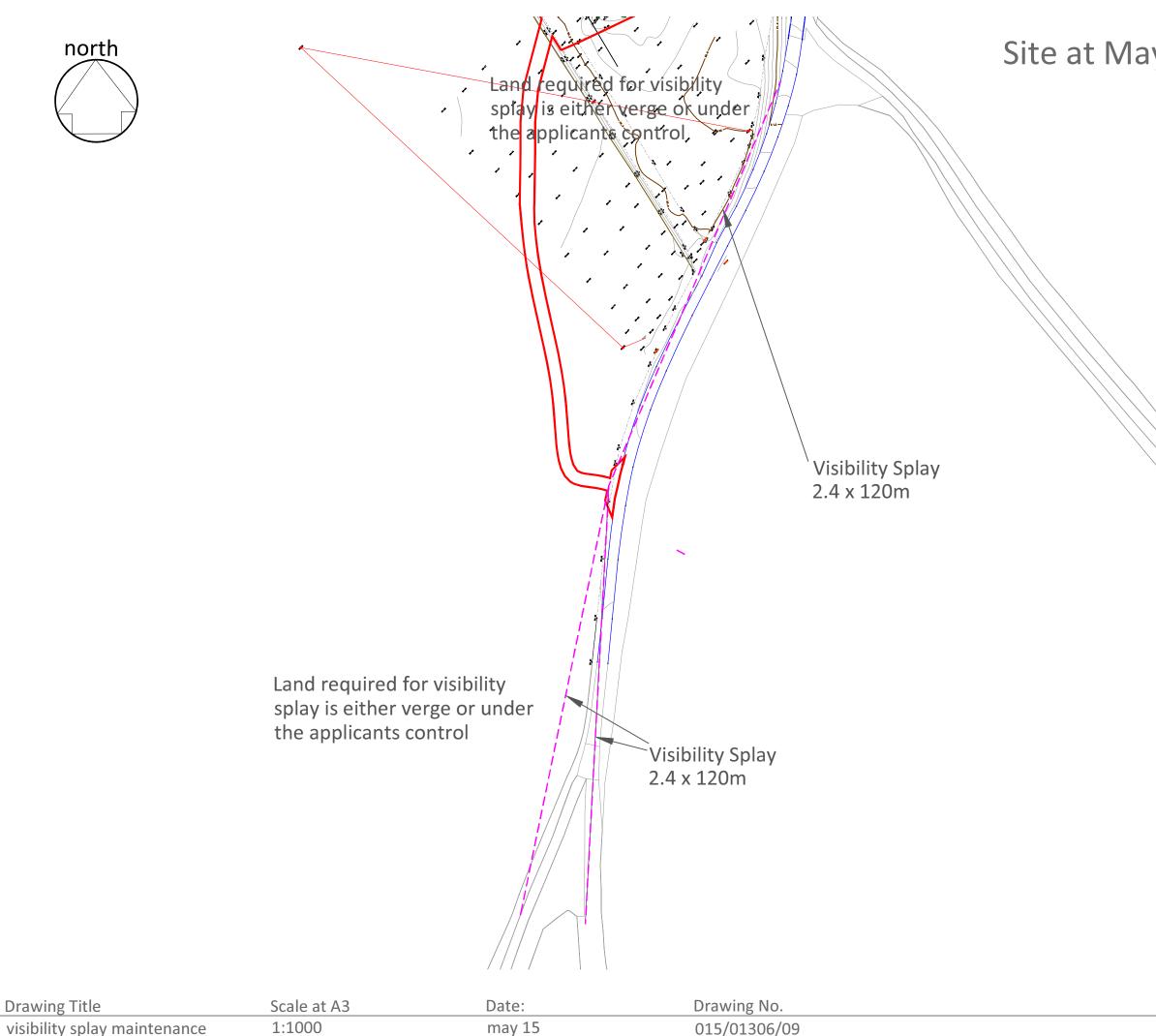
Drawing litle	Scale at A3	Date:	Drawing No.
site plan	1:500	may 15	015/01306/01

### Site at Mayne Farm, Elgin

# grant and geoghegan

chartered planning, development and architectural consultants

T:01343 556644 E:enquiries@ggmail.co.uk



#### Site at Mayne Farm, Elgin

Notes:

Area within splay to be maintained at the beginning of the summer season with additional cutting carried out as required or at The Moray Council Transportation departments request to ensure the area remains clear of any obstruction over 1.0m at all times.

All boundary fences to be set back out with the 2.4m requirements for the visibility splay.

The applicant will provide agreement with the house owner regarding the maintenance of the visibility splay.

Servitude right for the maintenance of the visibility splay to entered into the title deeds of the property.

## grant and geoghegan

chartered planning, development and architectural consultants

T:01343 556644 E:enquiries@ggmail.co.uk