

# The Moray Play Sufficiency Assessment 2023



#### **Moray Play Sufficiency Assessment 2023**

#### Introduction

The Planning Scotland Act 2019 places a statutory duty on Local Authorities to prepare Play Sufficiency Assessments (PSAs) to provide evidence of the sufficiency of formal and informal play spaces for children across neighbourhoods and the area. The PSA aims to provide an understanding of where children play, how good play spaces are, and if play spaces meet children and young people's needs. The PSA will inform the new Local Development Plan.

#### The Benefits of Play

Play is an inherent part of a happy childhood and is vital to children's physical and cognitive development as they grow. Open spaces, green infrastructure and outdoor play spaces are key components in successful placemaking, helping to create pleasant, liveable, healthy and resilient communities. Play is vital from the early stages of brain development and bonding with parents and carers and promotes independence and autonomy for teenagers.

#### **Formal and Informal Play**

The PSA considers the sufficiency of both formal and informal play opportunities.

**Formal** – Equipped play spaces. These are spaces specifically designed and managed for play and are essential in meeting the needs of children to play outdoors, to have fun and to relax. For the purpose of the PSA each equipped play area has been categorised as one of the following

- Local Area for Play (LAP)
- Local Equipped Area for Play (LEAP)
- Neighbourhood Areas of Play (NEAP)
- Destination Park

**Informal** – Non-equipped spaces. These are usually located within open spaces where the primary function is not play. Spaces include natural spaces, woodlands, beaches, and public realm areas.

#### **Key Findings**

- A total of 160 equipped play areas were identified, including 93 managed by Moray Council. The majority (120) of these were Local Equipped Areas of Play (LEAP) that are primarily designed for children 0-11 years with features and equipment for children beginning to play independently close to where they live.
- 43% of equipped play spaces were found to have good or high-quality play value. 39% of equipped play spaces were found to be of reasonable quality play value. 18% of equipped play spaces were found to be of poor-quality play value.
- 79% of households in Moray are within walking catchments of a reasonable, good or highquality equipped play area. The 21% out with a walking catchment is made up of 6% in towns and village and 15% in the countryside (out with a settlement boundary).
- A deficiency in provision for 11-17 years old has been identified.
- Dedicated space for 0-4 was also identified as a deficiency.
- Provision of inclusive and wheelchair accessible play opportunities are very limited across Moray.
- Provision for creative play opportunities within equipped play areas is limited.

- Moray benefits from many and varied attractive natural spaces that provide informal play opportunities. The rural nature of Moray means that most households have good access to informal play opportunities.
- The west of Elgin, east of Buckie Harbour/eastern parts of Portessie, in the South of Forres
  (St Leonards Road and eastern parts of Woodside Drive), the very far south of Aberlour
  and the west of Mosstodloch were identified as falling out with the walking catchments of
  a reasonable or better equipped play space.
- The wide catchment of some of the key play areas in Keith, Lossiemouth, and Fochabers meant that all but a handful of households were in the walking catchment of a reasonable or better equipped play area.

#### **Assessment Process**

Equipped play areas were identified across Moray using data held by the Moray Council Open Space Management service, play areas identified ENV in the LDP, from identifying where children told us they played and also by reviewing the OS MasterMap Topography layer using GIS. This identified 160 equipped play areas across Moray. This allowed an assessment of the quantity, quality and accessibility of equipped play areas to be completed. Site visits to all equipped play spaces were completed in the autumn of 2023. Data collected included a description of the play opportunities and an assessment of the quality of the play opportunity. Informal play spaces were identified from where children told us they played and reviewing LDP ENV's and the Open Space Strategy. Following assessment some play areas were not included within the Play Sufficiency Assessment as they had limited or restricted accessibility for example play equipment in some school grounds that was not open when schools were closed or where there was a requirement to "pay to play".

#### **Engagement and Consultation**

In preparing the Play Sufficiency Assessment Moray Council have sought to engage with children and young people, parents and carers, Community Councils and the public generally. A variety of methods were used to seek views.

- Two online surveys were conducted one aimed at children and young people and the other aimed at adults (including parents and carers and Community Councils).
- Planning officers held a session with pupils from Seafield Primary School. Pupils from primary
   5 to 7 helped to assess a play space and told us what was "tops" and "pants" about the
   space. Pupil feedback also helped to identify where children played informally.
- A similar session with children and parents identifying the positives (tops) and the negatives (pants) was held at New Elgin Primary School. This event also used mapping to review informal green spaces.
- As part of a shared learning day focused on local living at Elgin Academy S1 to S3 pupils completed a Place Survey which included questions about play/hanging out.
- As part of wider engagement on the new Local Development Plan community and drop-in sessions were held across Moray between March and September 2024. These allowed collection of views on play and open spaces.

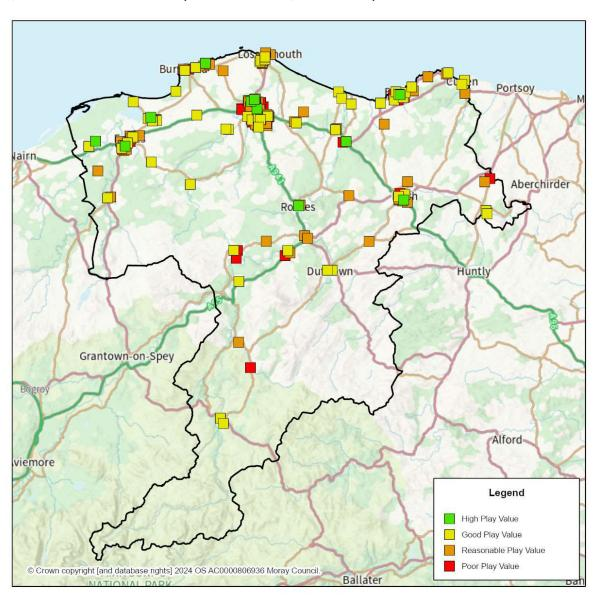
A summary of what people told us through this engagement and consultation is set out in Appendix 1.

#### **MORAY**

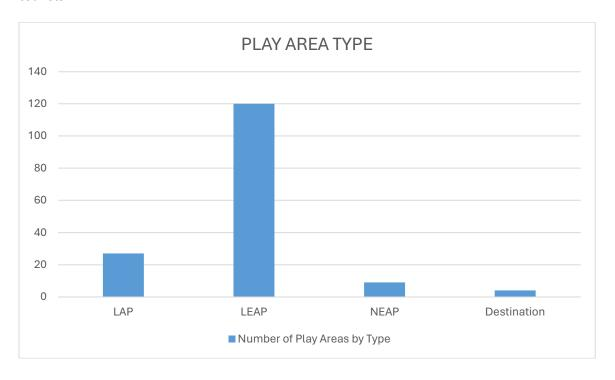
# **Equipped Play Areas**

160 equipped play spaces were identified across Moray. This includes 93 equipped play spaces managed by Moray Council. It is noted that not all play spaces that Moray Council are responsible for are included in the Play Sufficiency Assessment. For example, play equipment within school grounds that is not accessible out of school hours has not been assessed as part of the PSA due to the restricted access and therefore limited contribution made to play. Moray Council have also historically supported the management and maintenance of community and other play parks. The ownership/management of these play parks are identified as "other" in the summary table at appendix 2. The play area summary table at appendix 2 provides more detailed information on each play area assessed.

#### **EQUIPPED PLAY AREA LOCATION (INCLUDING PLAY QUALITY VALUE)**

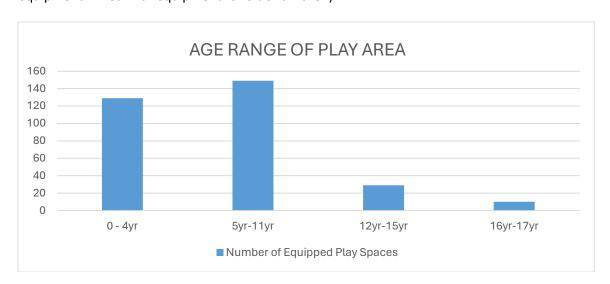


The majority (120) of play areas are Local Equipped Areas for Play (LEAP) which are areas of open space designed for children 0-11 years old, with features and equipment for children who are beginning to play independently close to where they live. 27 are Local Areas for Play (LAP) which are small play areas designed for young children. Neighbourhood Equipped Areas for Play (NEAP) make up 9 of the equipped play areas and provide a greater variety of opportunities for play for greater age range and may provide other facilities such skateboard ramps. Moray Council has identified four Destination Parks in Elgin, Forres, Aberlour and Keith which play a role within communities similar but catering to a wider catchment to NEAP and also attract visitors from a wider area including tourists.



The age range equipped play areas were suitable for was also assessed. This found the majority of equipped play areas were suitable for 0–11-year-olds. Very few play areas had equipment or facilities for older children and teenagers. The gap in provision for older children and young people was also identified through the engagement process. Engagement with young people identified that young people wanted "more things to do" with specific suggestions including more swings, trampolines, outdoor gym equipment, football goals, basketball hoops, pump track, athletics track, and better walking/mountain bike trails. More seating and sheltered seating was also suggested.

Whilst a number of play areas were identified as including equipment suitable for toddlers/0-4-year-old this was as part of parks for a wider age range and in some cases may only be one or two pieces of equipment suitable for 0-4 years. Engagement highlighted a lack of dedicated play space for toddlers (i.e. equipment and space set out for 0-4 years rather than some pieces of toddler equipment mixed with equipment for older children).



Play areas were assessed and scored against various criteria relating to the play space location, its design, the play opportunities provided, creative play opportunities and social play opportunities. This provided an overall indication of quality of the play value of the equipped play space. It should be noted that this scoring is wider than the condition of the equipment and a dated or older play areas could still score well due to its location, overall design and range of play opportunities identified. Moray Council Open Space assess the condition of all the equipped play spaces it manages annually (and the scoring for this is provided within the appendix to this report). This provides an indication of the condition of the play equipment. However, it has not been possible to collate this information for privately managed play spaces.

It should also be noted that the scoring used in the PSA assessment provides a snapshot of the quality of the play value. Play quality value will change as parks degrade over time, equipment is removed due to safety or also if new investment is made. Therefore, some play parks identified as reasonable or better during the assessment in 2023 could become poor over time.

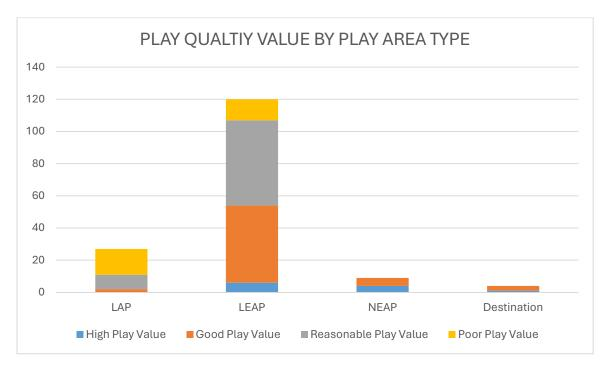
29 equipped play areas were identified as having poor quality play value and 62 as having reasonable quality play value. Only 11 spaces were considered to offer a high-quality play value experience with 58 good quality play value.

Across all assessments it was notable that there were very limited play spaces providing creative play opportunities such as sand play, den building, water play, space to perform/sing or space to chalk/paint. These were also elements highlighted within engagement.

Across Moray very limited inclusive and wheelchair accessible play opportunities were identified through the assessment process. This was also reflected in the survey results where parents of children with Additional Support Needs (ASN) noted a severe lack of play opportunities. Suggestions to support ASN within the design of play parks included secure parks with fencing, more natural and sensory play (including sand, water, sensory gardens and musical play), large supportive seats for swings, floor level roundabout with seats, larger play equipment to support older children (or to fit parent), wheelchair accessible equipment, accessible play equipment so not all slides are accessible by ladder or net, the ability to play together with able siblings/friends, ensure that surfaces to equipment (particularly inclusive equipment) are good including path surfaces, kerbs and gates, signage (Makaton, disability visible/invisible awareness) and shelter. Toilet access and changing facilities were identified as being important.



A significant proportion of the LAP's scored poorly this is largely due to the limited play opportunities these spaces provide. Similarly, NEAP/Destination Parks scored well due to their location (often close to other facilities), the range of play equipment and the other opportunities these spaces provided (e.g. playing fields, skate parks, good path network etc).



Across the whole of Moray approximately 21% of households are not within walking catchment of reasonable, good or high-quality play value equipped play space. This has been assessed by applying a buffer of 100m to LAPs, 400m for LEAPs and 1km for NEAPs and Destination Parks. A buffer was not applied to play areas identified as having poor play value quality. The 21% is made up of 6% of households within towns and villages and 15% being households in the countryside (or rural grouping).

#### **Informal Play Areas**

In addition to formal equipped play areas there are a variety of other spaces in and around Moray that provide opportunities for informal play. Moray benefits from many and varied attractive natural spaces that provide informal play opportunities. The rural nature of Moray, extensive woodland, river corridors and coast mean that most households have good access to informal play opportunities. These include woodlands, green corridors, the coast (including beaches) and natural spaces. Many of these are safeguarded from development within the LDP with ENV designations.

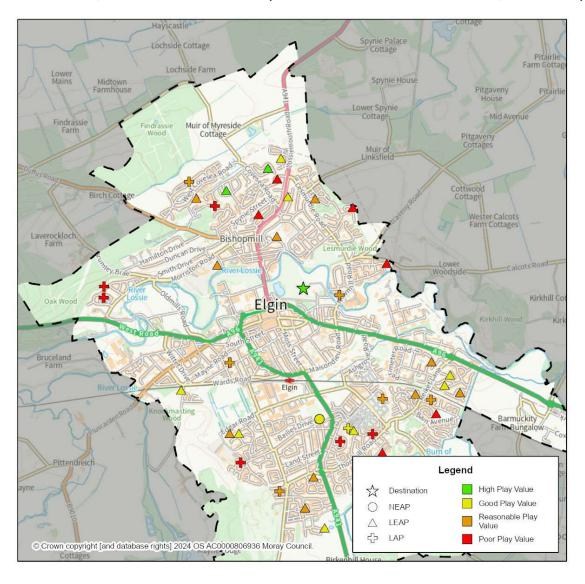
A review of the informal play opportunities was completed for the primary, secondary and tertiary settlements identified in the LDP2020 Spatial Strategy i.e. Elgin, Forres, Buckie, Lossiemouth, Keith, Fochabers, Aberlour and Mosstodloch. These spaces are designated ENV within the LDP and their quality has been assessed through the Open Space Audit.

# **ELGIN**

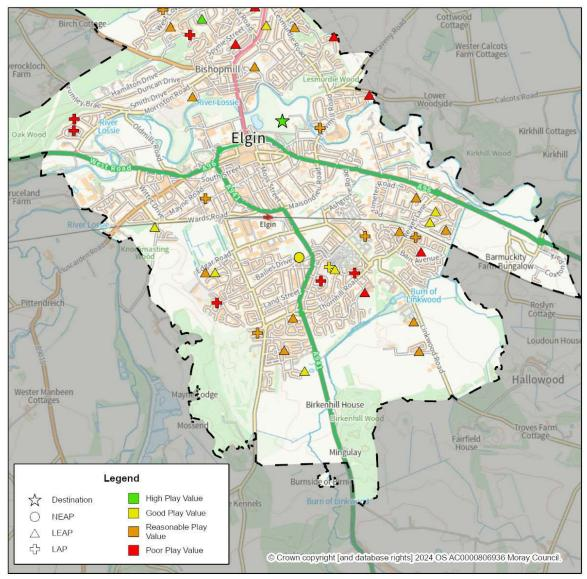
# **Elgin Equipped Play Spaces**

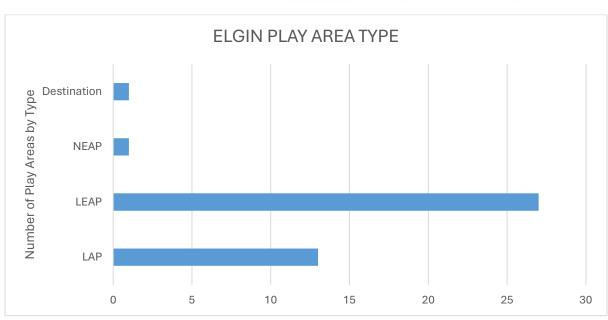
A total of 43 equipped play areas were identified which are broken down by type below. 19 of these are managed by Moray Council.

# ELGIN NORTH EQUIPPED PLAY AREA LOCATION (INCLUDING PLAY AREA TYPE AND PLAY QUALITY VALUE)



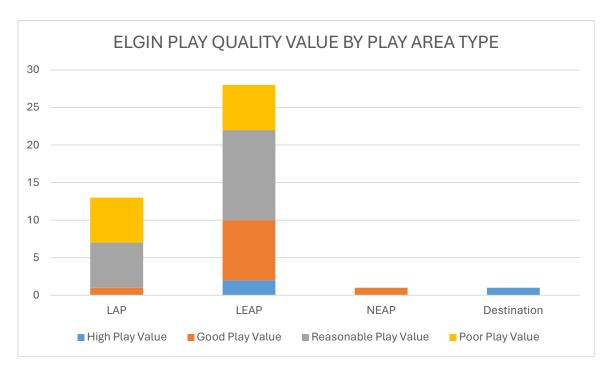
#### ELGIN SOUTH EQUIPPED PLAY AREA LOCATION (INCLUDING PLAY AREA TYPE AND PLAY QUALITY VALUE)





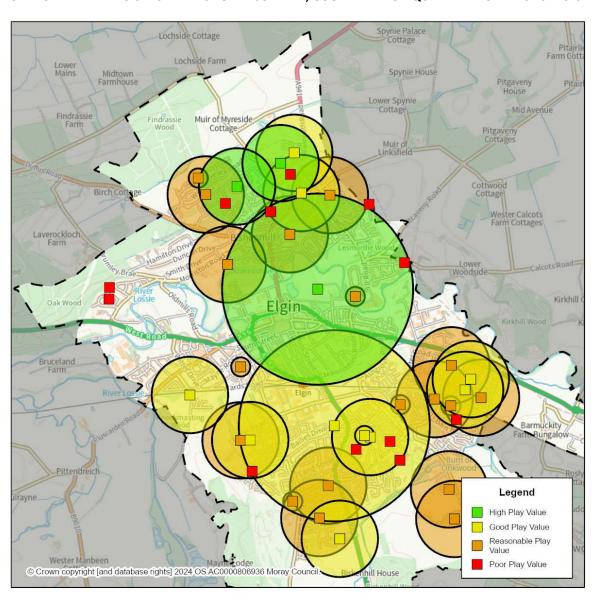
12 equipped play areas were identified as having poor quality play value and 18 as having reasonable quality play value. Three spaces were considered to offer a high-quality play value experience with 10 scored good quality play value. The spaces scoring high include Cooper Park and two parks managed by the MOD (Spynie Brae and Myreside Circle). Half of the poor equipped play spaces were LAPs, with the other half LEAPs.



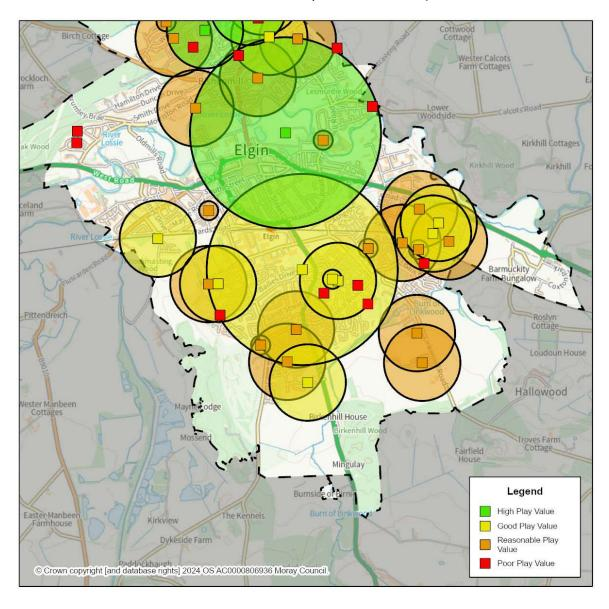


Within Elgin just over 6% of households are not within a reasonable walking distance to a reasonable quality play value or better equipped play space (based on catchments/buffers set out above). Areas identified as out with walking catchments of a reasonable or better equipped play space include the west of Elgin. This includes around the Duncan/Hamilton/Smith Drive areas and around McIntosh Drive where two LAPs with a limited catchment are rated poor. The area around Bruceland Road and streets around Westend Primary School (including Forteath and Grant Street) are highlighted as being out with the walking catchment of a reasonable or better equipped play area. Housing at Bain Road and around the former Linkwood Steading is also highlighted as not being within the walking catchment of a reasonable or better equipped play space due to the play park at Bain Avenue being identified as having poor play value quality.

#### ELGIN NORTH WALKING CATCHMENTS TO REASONABLE, GOOD AND HIGH-QUALITY PLACE VALUE SPACES



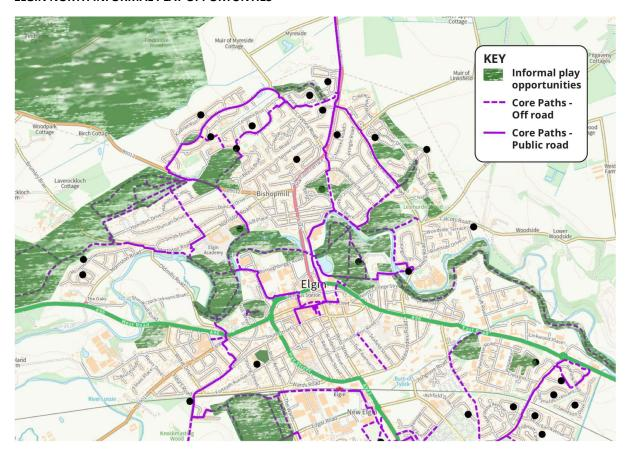
# ELGIN SOUTH WALKING CATCHMENTS TO REASONABLE, GOOD AND HIGH-QUALITY PLACE VALUE SPACES



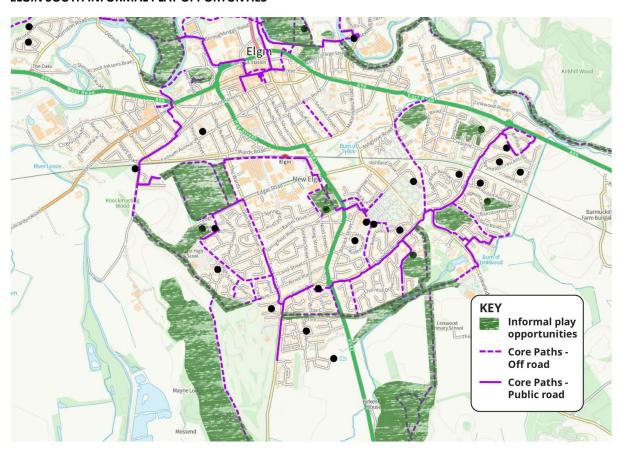
# **Elgin Informal Play Opportunities**

In Elgin informal play opportunities are made up of amenity greenspace, green corridors, and natural spaces that are designated ENV within the LDP.

# **ELGIN NORTH INFORMAL PLAY OPPORTUNTIES**



#### **ELGIN SOUTH INFORMAL PLAY OPPORTUNTIES**



Woodlands around Elgin provide opportunities for informal play these include the Oak Wood, Quarrel Woods, Marleon/Lesmurdie Wood, Maggot Wood, Mayne Wood and Birkenhill Wood. These woodlands provide opportunities for informal play including potential for tree climbing/swinging, den building, sign posted walks and mountain bike trails. Parts of Quarrel Woods have a fairy village set out along the paths. Children also told us that they travel to Findrassie Woods to play. The green corridor along the River Lossie provides a variety of informal play opportunities. These include cycling on the flood alleviation cycle paths, playing and den making in the woodlands around Morriston playing fields, running and games along the open areas at Borough Briggs, connecting with nature along the river banks and informal play opportunities within the Biblical Gardens. This corridor also links key recreational and play spaces like Morriston playing fields, Moray Leisure Centre, Cooper Park and the Biblical Gardens. Along the Linkwood Burn informal play opportunities include rope swings, tree climbing and walking routes. Another key natural space is The Wards Wildlife Site where there is a path network with opportunities to connect with nature including pond dipping.

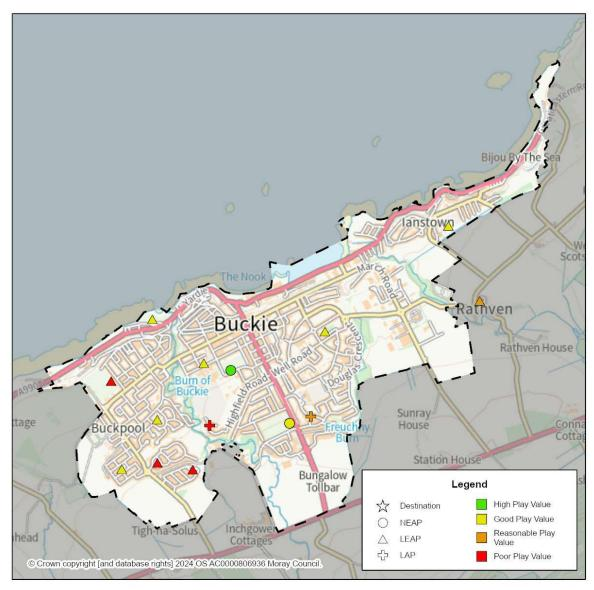
Playing fields at Morriston Playing fields, Bishopmill Primary School, Bremner Drive Playing Field, Deanshaugh, Cooper Park, Borough Briggs, West End Primary School, Doocot Park, Elgin High School, and Thornhill provide opportunities to round around, play games, have a kickabout or other sports when these are not being used by clubs/school. Amenity greenspace also provide some limited play opportunities including space to run around. In Elgin these spaces include the Duffus Heights amenity area, amenity space around Covesea Rise, amenity land between Marleon Field and Chandlers Rise, Pinefield, and Fairway Avenue.

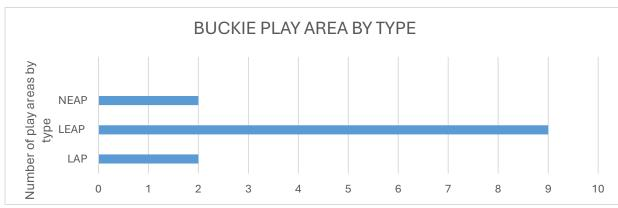
#### **BUCKIE**

# **Buckie Equipped Play Areas**

A total of 13 equipped play areas were identified in Buckie which are broken down by type below. Eight of these are managed by Moray Council.

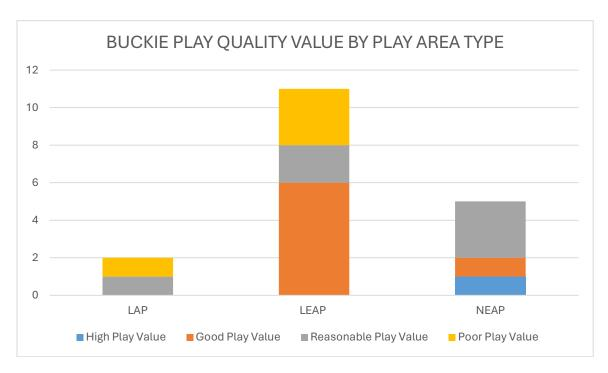
# **BUCKIE EQUIPPED PLAY AREA LOCATION (INCLUDING PLAY AREA TYPE AND PLAY QUALITY VALUE)**





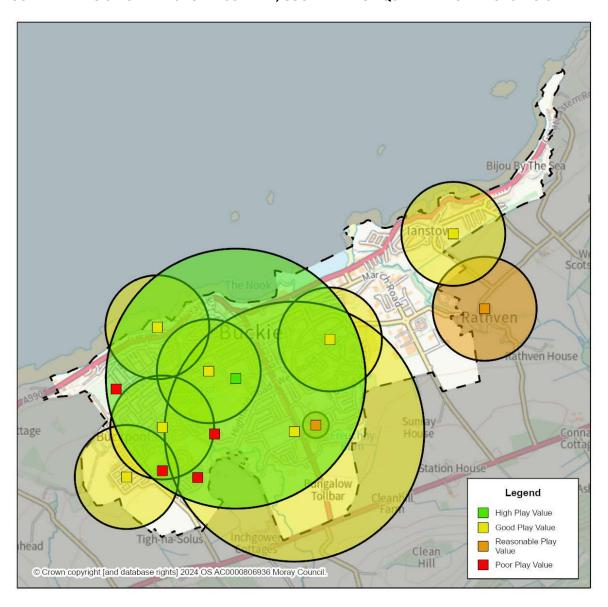
Four equipped play areas were identified as having poor quality play value and one as having reasonable quality play value. One space was considered to offer a high-quality play value experience with seven scoring good quality play value. The space scoring high was Ian Johnston.





Within Buckie approximately 5.5% of households are not within a reasonable walking to a reasonable quality play value or better equipped play space (based on catchments/buffers set out above). The main area out with a walking catchment to reasonable or better equipped play space is to the east of Buckie harbour around Blantyre Street and around Aboyne/Richmond and Grant Street with more easterly parts of Craigbo and Portessie also falling out with walking catchments. Further east at Strathlene households are also out with walking catchments.

# **BUCKIE WALKING CATCHMENTS TO REASONABLE, GOOD AND HIGH-QUALITY PLACE VALUE SPACES**



#### **Buckie Informal Play Opportunities**

In Buckie informal play opportunities are largely made up of amenity greenspaces, green corridors and natural spaces along the coast.

#### **BUCKIE INFORMAL PLAY OPPORTUNTIES**



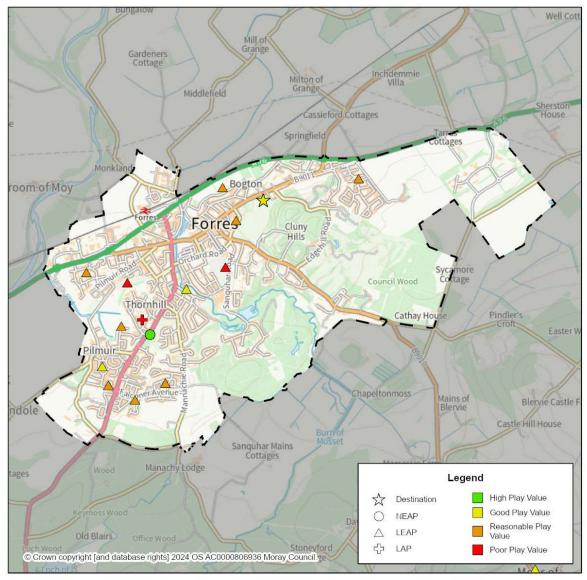
The three burn corridors, Burn of Buckie, Freuchny Burn and Rathven Burn provide some opportunities for informal play with routes through riparian woodland including tree climbing, den building and opportunities to connect with nature. However, the play opportunities are restricted due to the steep gradients. Former railways east to west through the town have created corridors that incorporate amenity greenspace and walking and cycle routes connecting to the countryside and coast. Informal play opportunities include green areas to run around and play in with small fenced amenity spaces with seating on Carlton Terrace. To the south east the former railway line has created a green corridor that links to Millbank Primary School. This space could potentially create space to play ball games or run around. Playing fields at Buckie High School, Merson Park, Linzee Gordon Park and Port Essie Primary School provide opportunities for both kickabouts and for sports when not in formal use by schools/clubs. To the east the Coastal Path connects to the beach at Strathlene with opportunities for informal play including sandcastles, rock pools, and paddling. To the west the shore line is rockier providing opportunities to explore rock pools where the shore is accessible and some limited play opportunities along the coastal path where drying greens provide some opportunity to run around and play games. Queen Street Gardens are more formal gardens with part of this a community orchard.

# **FORRES**

# **Forres Equipped Play Areas**

A total of 15 equipped play areas were identified in Forres. Ten of these are managed by Moray Council.

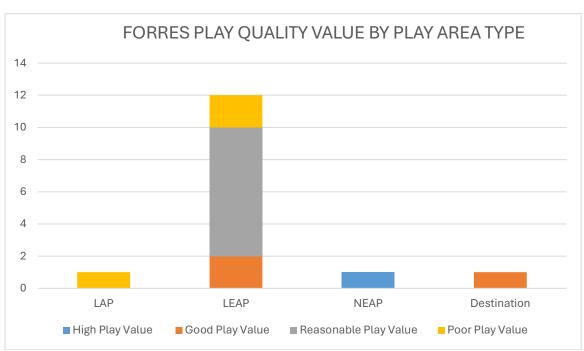
# FORRES EQUIPPED PLAY AREA LOCATION (INCLUDING PLAY AREA TYPE AND PLAY QUALITY VALUE)





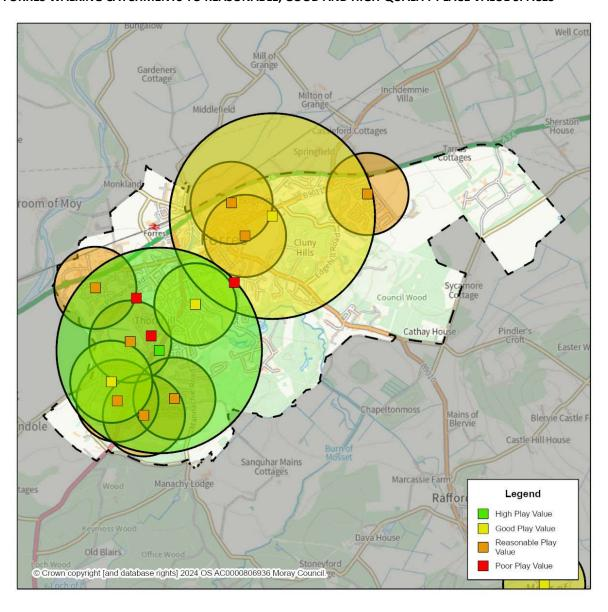
Three equipped play areas were identified as having poor quality play value and eight as having reasonable quality play value. One space was considered to offer a high-quality play value experience with three scoring good quality play value. The space scoring high was the recently replaced Mannachie park.





Within Forres approximately 3.6% of households are not within a reasonable walking distance to a reasonable quality play value or better equipped play space (based on catchments/buffers set out above). Areas out with a walking catchment to a reasonable or better equipped space include the eastern parts of St Leonards Road (east of Leanchoil) and eastern parts of Woodside Drive/Park. However, it is noted these areas have very good access to informal play opportunities within woodlands. There is a small area to the west of Market Street where parts of some streets just fall out with walking catchments for a number of play parks.

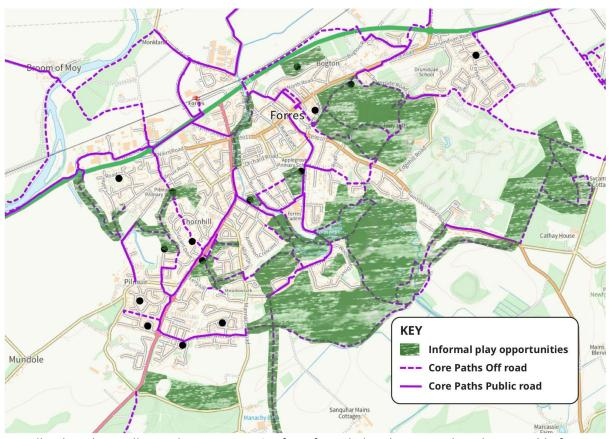
#### FORRES WALKING CATCHMENTS TO REASONABLE, GOOD AND HIGH-QUALITY PLACE VALUE SPACES



#### **Forres Informal Play Opportunities**

In Forres informal play opportunities are largely made up of amenity greenspace, green corridors, and natural spaces that are designated ENV within the LDP.

#### **FORRES INFORMAL PLAY OPPORTUNTIES**



Woodland at Cluny Hill provides opportunities for informal play close to and easily accessible from Grant Park. In the south of Forres Sanquhar Loch and Wood is an extensive area of mixed woodland with tracks, benches and picnic areas located throughout. To the east of Forres Muiry/Council Wood is another woodland with sign posted routes. This and parts of Sanquahr Wood are owned and managed by the Forres Community Woodlands Trust with one of their aims being to promote the woodlands as a highly valued environmental and educational asset. This includes school and nursery groups visiting the woodlands. Sanquhar, Muiry and Cluny Hill provide many opportunities for informal play including potential for tree climbing/swinging, den building, sign posted walks and mountain bike trails. Benches and picnic areas also provide spaces to hangout and meet up with friends. Fairyhill Woods to the south of the Ferrylea neighbourhood provides similar opportunities for informal play with a less formalised path network.

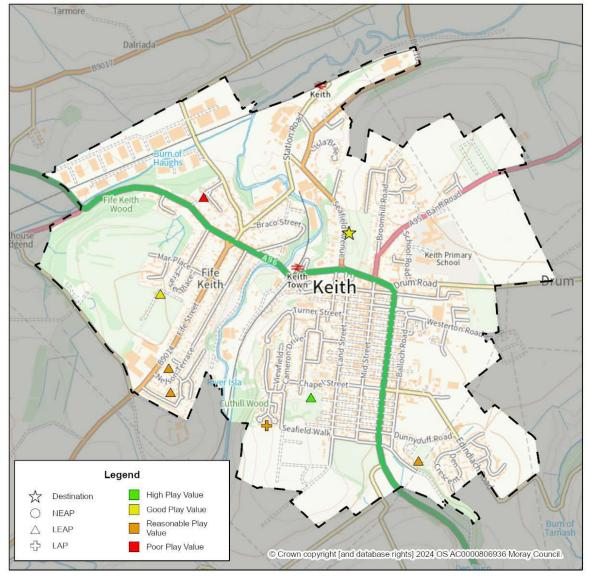
Playing fields at Roysvale, at Randolph Lane, at Thornhill (behind the medical practice), at Bogton, at Fleurs Place and the Forres Academy playing fields provide opportunities for both kickabouts and for sports. Parts of the flood alleviation scheme to the west of Forres provide opportunities for walks and to cycle. Through the centre of Forres the green corridor along the Mosset Burn provides opportunities to connect with nature and in some parts space to run around and play games like hide and seek. Equipped play parks like Grant Park, Mannachie, Bogton and the play area to the west of Thornhill are set within wider open spaces that provide opportunities for informal play.

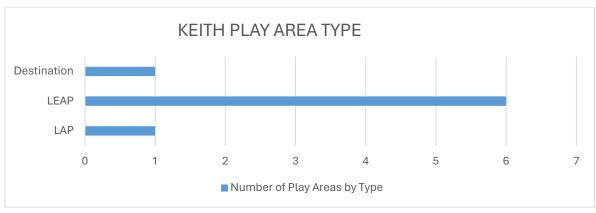
# **KEITH**

# **Keith Equipped Play Areas**

Eight equipped play spaces were identified in Keith. Six of these are managed by Moray Council.

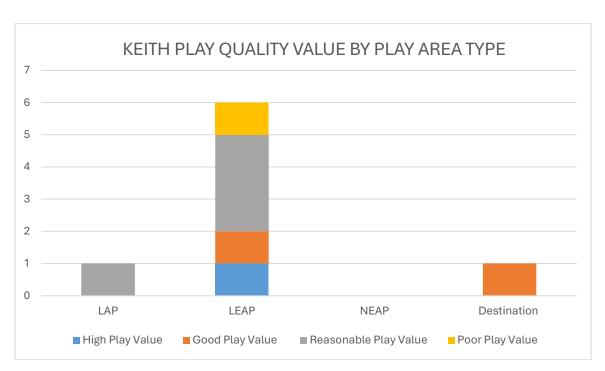
# KEITH EQUIPPED PLAY AREA LOCATION (INCLUDING PLAY AREA TYPE AND PLAY QUALITY VALUE)





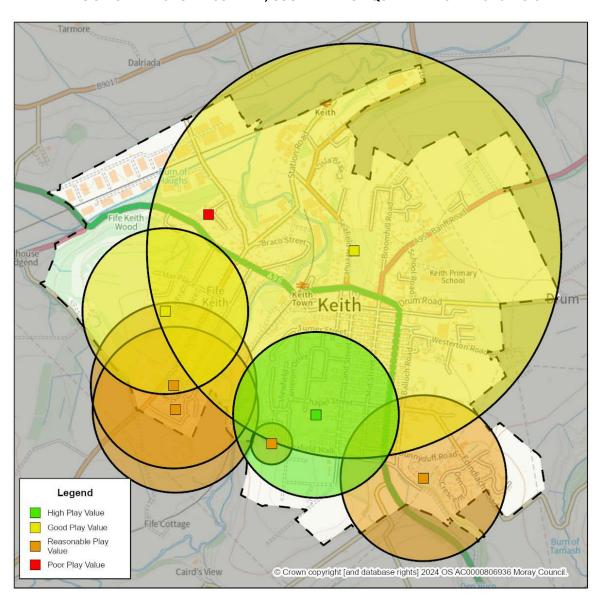
One equipped play area was identified as having poor quality play value and four as having reasonable quality play value. One space was considered to offer a high-quality play value experience with two scoring good quality play value. The space scoring high was the Cuthil Park which includes a skate park and playing field.





Within Keith only a handful of households (less than 5) are not within a reasonable walking distance to a reasonable quality play value or better equipped play space (based on catchments/buffers set out above). However, it is noted that whilst south and west of Keith have a number of smaller parks central and eastern Keith are primarily served by St Rufus Park only. This is a Destination Park with a 1km walking catchment. This distance could limit visits by younger children and be barrier to children accessing the play space independently particularly given the busy roads that may require to be crossed. It is noted that play provision (primarily aimed at younger children) will be included within the Banff Road housing development.

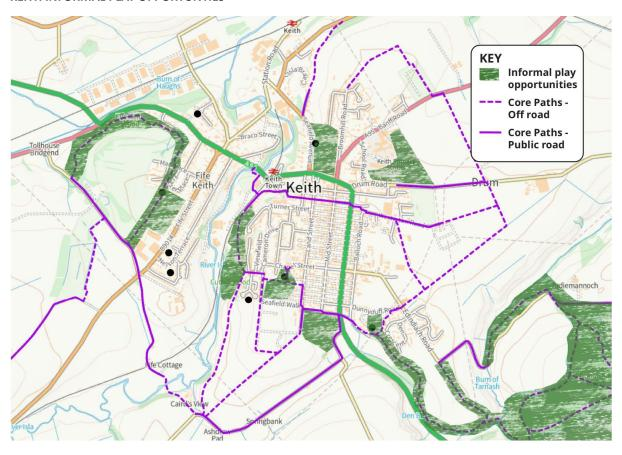
#### KEITH WALKING CATCHMENTS TO REASONABLE, GOOD AND HIGH-QUALITY PLACE VALUE SPACES



#### **Keith Informal Play Opportunities**

In Keith informal play opportunities are largely made up of amenity greenspace, green corridors, and natural spaces that are designated ENV within the LDP.

#### **KEITH INFORMAL PLAY OPPORTUNTIES**



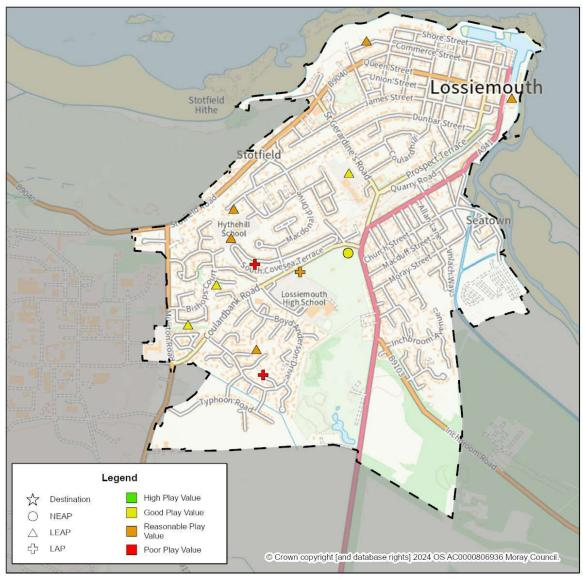
Cuthil Wood, Fife Keith Woods and the woodland strip at the Den provide opportunities for informal play. The informal play opportunities include potential for tree climbing/swinging, den building, connecting to nature and sign posted walks and mountain biking. The River Isla corridor extends through the town however the play opportunities are limited with steep topography and access restrictions limiting opportunities to around waymarked routes and more open areas. Playing fields at Fife Park, Keith Grammar, Seafield Park, and at Cuthil Park provide opportunities for both kickabouts and for sports when not in formal use by schools/clubs. Equipped play parks like St Rufus Park and Cuthil Park are set within wider open spaces that provide opportunities for informal play. The wider countryside around Keith includes woodlands managed by Forestry and Land Scotland at Dunnyduff. These are some distance from Keith but are accessible on core paths that avoid roads.

# **LOSSIEMOUTH**

# **Lossiemouth Equipped Play Areas**

12 equipped play spaces were identified in Lossiemouth. Eight of these were managed by Moray Council with several other play spaces managed by the Ministry of Defence.

# LOSSIEMOUTH EQUIPPED PLAY AREA LOCATION (INCLUDING PLAY AREA TYPE AND PLAY QUALITY VALUE)



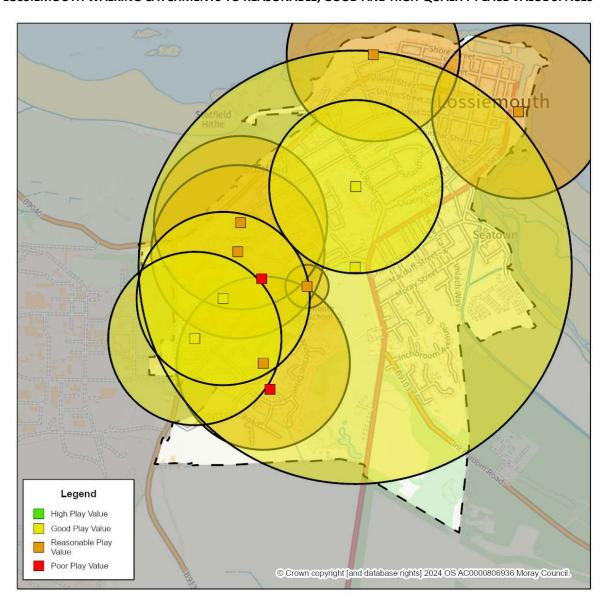


Two equipped play areas were identified as having poor quality play value and six as having reasonable quality play value. Four play areas were considered to have good quality play value. No space scored high.



Within Lossiemouth only a handful of households (less than 5) are not within a reasonable walking distance to a reasonable quality play value or better equipped play space (based on catchments/buffers set out above). However, whilst the west and north of Lossiemouth are covered by a number of equipped parks the east of Lossiemouth is only within the catchment of the NEAP at the High School playing fields. For many households' access to this space would involve crossing Elgin Road. This includes households from Inchbroom Avenue, Moray Street, Macduff Street, Seatown, Hillocks Way and Gilmour Crescent.

#### LOSSIEMOUTH WALKING CATCHMENTS TO REASONABLE, GOOD AND HIGH-QUALITY PLACE VALUE SPACES



#### **Lossiemouth Informal Play Opportunities**

In Lossiemouth informal play opportunities are largely made up of amenity greenspace, green corridors, and natural spaces that are designated ENV within the LDP.

# Stotfield Stotfield

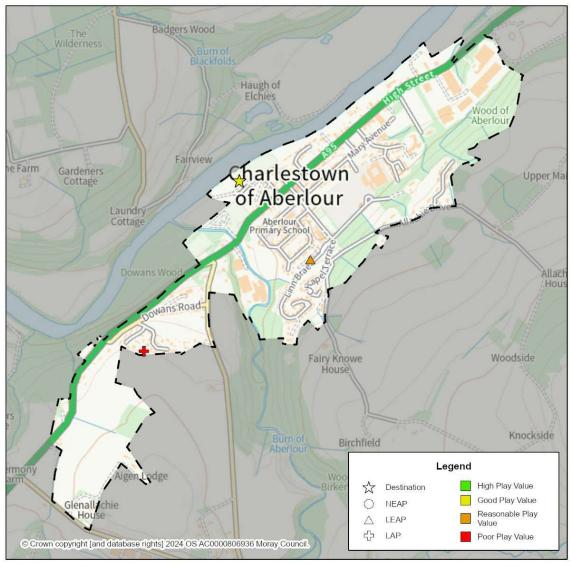
Woodland to the east of Lossiemouth includes informal play opportunities potential for tree climbing/swinging, den building, connecting to nature and sign posted walks and mountain biking. The OPP1 former Sunbank quarry which has started to naturalise is used informally for walks and offers some informal play opportunities. The former railway line provides a route for walking and cycling. Marine Park, Lossiemouth High School, Hythehill School and St Geradine's playing fields provide space for informal kickabout and sports when not being used formally by clubs/schools. Smaller areas of amenity space, for example on Dean Terrace, Moray Street, Coulardhill and Hillocks Way, provide space to run around and play games. The more formal James Square and Market Cross provide more limited play opportunities but offer benches to potentially be used to meet or socialise. The Old Station Park and promenade area has been used for informal skateboarding with the "Station" building potentially providing an informal stage for plays. The esplanade provides a range of benches and picnic area that provide potential to socialise. Lossiemouth provides good access to two sandy beaches with opportunities to play in the dunes, build sandcastles, paddle and opportunities for older children to surf. Equipped play parks like Commerce Street and at the High School Playing fields are set within wider open spaces that provide opportunities for informal play.

# **ABERLOUR**

# **Aberlour Equipped Play Areas**

Three equipped play areas were identified in Aberlour, all of which are managed by Moray Council.

# ABERLOUR EQUIPPED PLAY AREA LOCATION (INCLUDING PLAY AREA TYPE AND PLAY QUALITY VALUE)



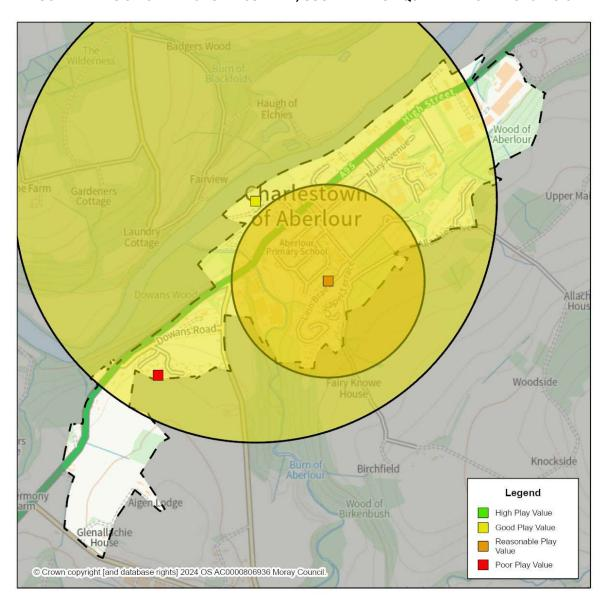


One equipped play area was identified as having poor quality play value and one as having reasonable quality play value. One equipped play area was considered to have good quality play value. No space scored high. The good play area was Alice Littler.



Within Aberlour approximately 4% of households are not within a reasonable walking distance to a reasonable quality play value or better equipped play space (based on catchments/buffers set out above). The very far south west of Aberlour along the A95 is out with the walking catchment of a reasonable or better play area. However, it is noted that large parts of Aberlour are only served by Alice Littler Park which is a destination park with many households on the edge of the 1km buffer.

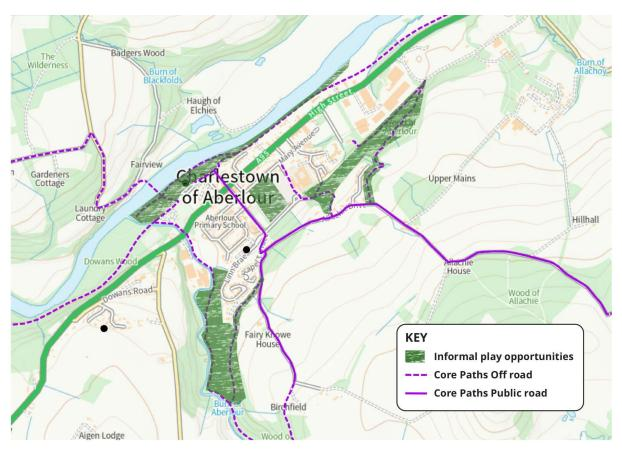
# ABERLOUR WALKING CATCHMENTS TO REASONABLE, GOOD AND HIGH-QUALITY PLACE VALUE SPACES



#### **Aberlour Informal Play Opportunities**

In Aberlour informal play opportunities are largely made up of woodlands and the green corridor along the River Spey/Speyside Way.

#### ABERLOUR INFORMAL PLAY OPPORTUNTIES



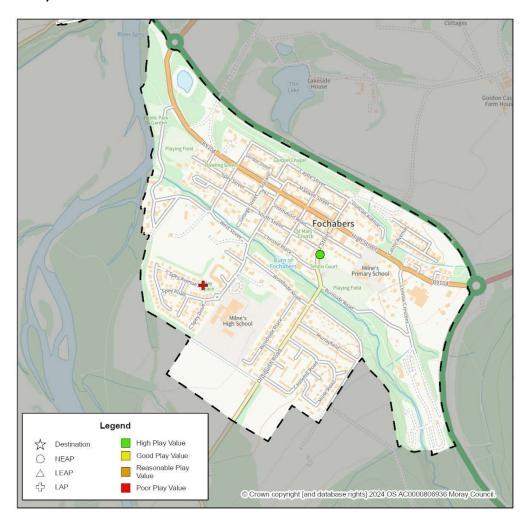
Alice Littler Park includes an equipped play area, but the wider park includes flat areas and areas with tree planting that provide informal play opportunities including space to run around, space for kickabouts, opportunities for games like hide and seek, and waymarked walking and cycling routes. Within the park there are benches and picnic areas which could provide opportunities to socialise and meet up. Due to the steeply sloping banks access to the River Spey is limited. Woodland to the south of Linn Braes provides opportunities for informal paly including tree climbing/swinging, den building, walks and opportunities to connect with nature. A woodland walk leads to Linn Falls where there are opportunities to paddle and splash. Woodland to the south of Walkers factory and around Aberlour House also provide some informal opportunities for play. The gradient of the woodland and land at Braes of Allachie (to the south of Speyside High playing field) means the opportunities for informal play in this area are limited. The playing field at Speyside High School provides opportunity for informal sports and kickabouts when not in use. The wider countryside around Aberlour includes routes like the Speyside Way and core paths to the north and south of the town which connect to woodlands and countryside.

# **FOCHABERS**

# **Fochabers Equipped Play Areas**

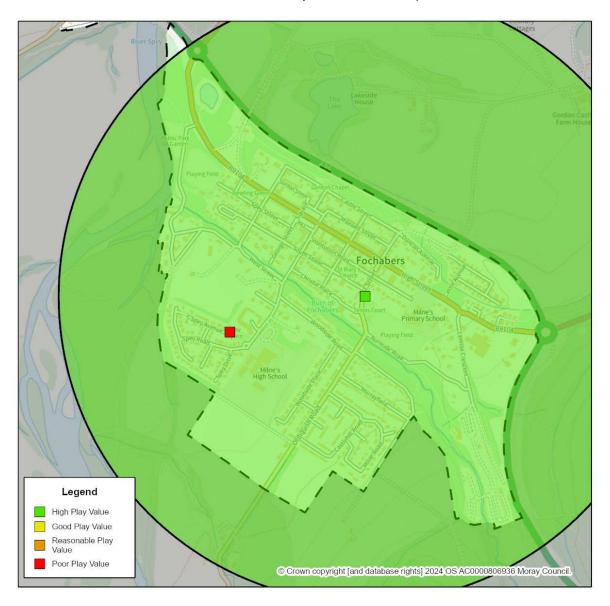
Two equipped play areas were identified. One is a NEAP at the playing fields which scored high quality play value and is managed by the Council. The other is a small LAP at Milnecroft.

# FOCHABERS EQUIPPED PLAY AREA LOCATION (INCLUDING PLAY AREA TYPE AND PLAY QUALITY VALUE)



All households within Fochabers are within the 1km buffer/catchment to the park at Fochabers Playing Fields. The number of play spaces within Fochabers is very limited with only a small LAP at Milnecroft and the park at Fochabers playing fields. The low number of play parks was also identified through engagement. This means a significant portion of households are over 400m from an equipped play area.

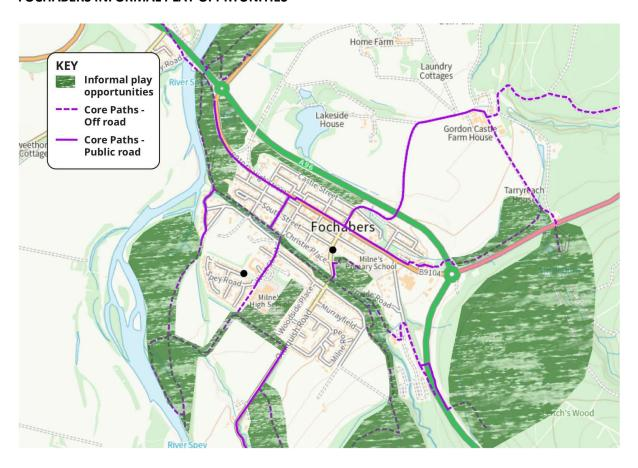
### FOCHABERS WALKING CATCHMENTS TO REASONABLE, GOOD AND HIGH-QUALITY PLACE VALUE SPACES



#### **Fochabers Informal Play Opportunities**

In Fochabers informal play opportunities include amenity greenspace, green corridors, and natural spaces that are designated ENV within the LDP.

#### **FOCHABERS INFORMAL PLAY OPPRTUNITIES**



Amenity space to the north of Castle Street includes mature broadleaf trees with grass areas that provide opportunities for informal play including rope swings. Green corridors and natural spaces along the River Spey, Speyside Way and the Burn of Fochabers which include attractive woodland provide opportunities to connect with nature, potential for den building, tree climbing and walks. These also provide opportunities to meet and socialise with benches provided. Children told us they meet friends at "the pinny". Playing fields at Milnes High School also provide opportunity for informal kickabouts out with school hours.

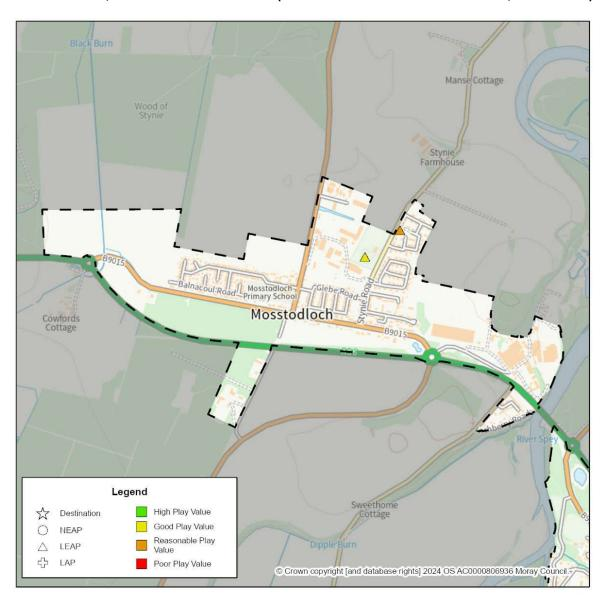
The wider countryside around Fochabers includes woodlands managed by Forestry and Land Scotland. These provide a range of informal play opportunities including den building, mountain bike trails, sign posted walks and opportunities to connect with nature. However, during public consultation children told us that getting to some of the bike tracks involved crossing the A96 which created a barrier to them accessing these independently. To the north of Fochabers are the grounds of Gordon Castle (Gardens and Designed Landscapes) which provide easily accessible walks within the policy style woodland, small lake and castle grounds.

# **MOSSTODLOCH**

# **Mosstodloch Equipped Play Areas**

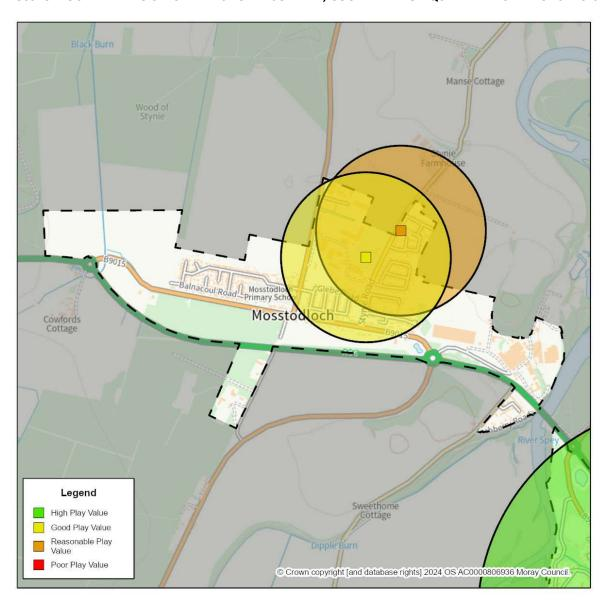
Two play spaces were identified in Mosstodloch both LEAPs. One is managed by Moray Council at Speymouth Hall which scored good. The other play space at Speymouth Drive has reasonable quality play value.

# MOSSTODLOCH EQUIPPED PLAY AREA LOCATION (INCLUDING PLAY AREA TYPE AND PLAY QUALITY VALUE)



Within Mosstodloch approximately 29% of households are not within a reasonable walking distance to a reasonable quality play value or better equipped play space (based on catchments/buffers set out above). Both the equipped play areas identified are to the east of the village which means that the housing to the west of the Primary School is over 400m from an equipped play area. The school playing field offers some play opportunities for this western part of Mosstodloch but does not contain play equipment.

### MOSSTODLOCH WALKING CATCHMENTS TO REASONABLE, GOOD AND HIGH-QUALITY PLACE VALUE SPACES



### **Mosstodloch Informal Play Opportunities**

In Mosstodloch informal play opportunities are largely made up of natural spaces that are designated ENV within the LDP.

#### **MOSSTODLOCH INFORMAL PLAY OPPORTUNITES**



Balnacoul Wood includes informal play opportunities with potential for tree climbing/swinging, den building, connecting to nature and sign posted walks and mountain biking. At the entrance to the woods there is a picnic site with benches and seating providing opportunities to meet up and socialise. To the rear of Pinewood Road, the core path goes through space with trees, hedges and gorse. This route connects through to Stynie Woods to the north of Mosstodloch. To the east of Mosstodloch the trees and green space beside the Scout Hall also provide opportunities for informal play. Smaller amenity green spaces for example at Spey Walk and Mossmill Park provide some limited space to run around or play games. Playing fields at Mosstodloch Primary School and Speymouth Hall provide opportunities for informal kickabouts or other sports when not in use by schools/clubs.

#### **APPENDIX 1**

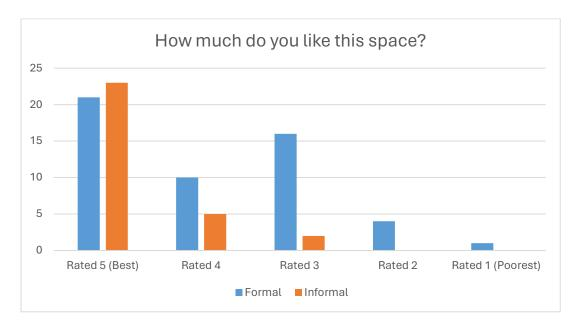
### **Engagement and Consultation Summary**

#### Children

Online survey was sent to all primary schools in Moray with a request for this to be circulated to pupils to complete. This survey included a mapping function allowing children to drop a "pin" where they played. A total of 84 children responded to the survey. Two of these were for spaces out with Moray (Nairn splash park and Aden Country Park) and were removed from the analysis but perhaps highlight a gap in provision within Moray.

The age range of respondents was between 2 year and 14 years old who commented on 52 formal equipped play spaces and 30 informal spaces. The informal spaces identified were mainly woods and beaches with some children identifying rivers/burns/ponds and green spaces.

Children rated the majority of spaces highly scoring most spaces five. No informal spaces scored below three and only five formal spaces scored below 3.



Children talked positively about building dens in the woods, climbing trees, cycling down hills, scootering, meeting friends, playing football, and watching nature. Several children mentioned swimming in harbours, lochs and in the sea. They also mentioned they liked spaces as they were close to where they live.

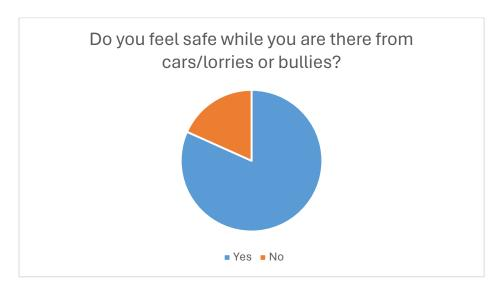
"I like the beach because I can play with the sand and dipping my toes in the water and running down the sand dunes".

"I love looking at nature here but would also love if there was a park in the middle too."

"We like it cos we can build dens and find treasure down the burn".


"There are no swings or other play items for my age group it's all for babies and toddlers."

Some children noted that they don't always feel safe with broken glass, and older children picking on them. One respondent noted the lack of facilities for basketball noting they used a rundown court that was overgrown. One respondent said they travelled to Craigellachie to play as the play parks in Archiestown and Aberlour don't have enough play equipment.



Suggestions for improvements included more play parks, more varied equipment, skate park/learner ramps, logs to climb on, splash pad, community garden, sand pit, marking out pitches, sheltered seating, and a smooth area for scooting/skating.

In addition to the Moray wide survey more focused work was completed with a group of P5-7 pupils from Seafield Primary School in Elgin and parents and children at New Elgin Primary School. This included mapping green and play spaces. This helped to identify where children play and their perceptions of the play spaces. This helped to gain an understanding of where children played out with equipped play areas including woodlands, river/burn corridors, and grassed open spaces. The mapping helped to provide an indication of the distance children were walking, often independently, to access both formal and informal play spaces. Children were also asked to consider what they liked about play spaces and write/draw this on a top, they also considered what they found poor or disliked and wrote this on pants. The key issues raised include the lack of provision for different ages of children across play spaces, existing equipment needing to be replaced, the lack of natural/imaginative play opportunities, limited opportunities for exciting or challenging play, poor accessibility for wheelchair users and lack of equipment for those with disabilities. The lack of nature within wider greenspaces was also highlighted with suggestions for more tree planting and wildflower areas.



#### **Young People**

Over 400 pupils at Elgin Academy completed a Place Survey and told us where they hung out and played. A significant portion of young people highlighted parks, playing fields, and woods in their responses with specific places mentioned including Cooper Park, the Oakwoods and Morriston playing fields. A lot of young people also noted they went to the astro turf, skate park and golf course. Hanging out in town was also a common answer. A smaller portion of young people noted that they visited green spaces and school playgrounds. A portion of the young people said there was nowhere to hang out or play and some specifically noting they live rurally without places to hangout.

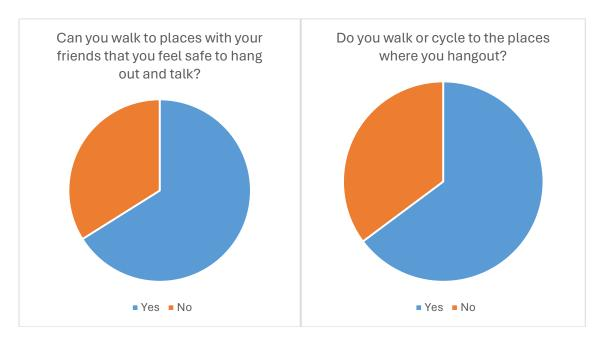
Young people were also asked what they liked about the places they hung out or played. Whilst "nothing" was a common response others young people referenced "the fun things to do", walking and mountain bike trails, being able to play sport (football and cricket), and the nature. A significant number of responses noted they liked the amount of space there was and the peacefulness of spaces for example one respondent noted "space to walk away from traffic and people" and "empty just me and my friends". Somewhere to meet friends was highlighted in a number of responses with places to sit and hangout mentioned. The proximity to where young people lived and that spaces were free were noted by a number of young people. Interestingly swings were highlighted in a significant number of responses as something young people liked about spaces. One respondent noted that they like the space because "nobody can see us mucking about".

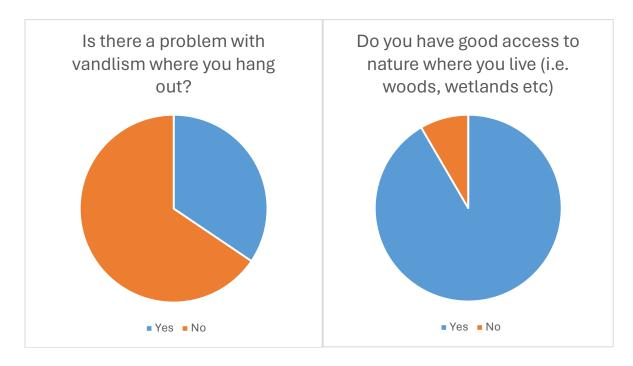
Common themes when asked what could be done to make the spaces better were:

- Updated/better range of play equipment.
- More for older children and young people as they felt play spaces focused on younger children.
- Adding more trees and landscaping to spaces
- Tidying up spaces -removing broken glass, rubbish and dog foul

Many respondents said, "add more thing to do" and some specific suggestions included more swings, trampolines, outdoor gym equipment, provision of football goals, pump track, basketball

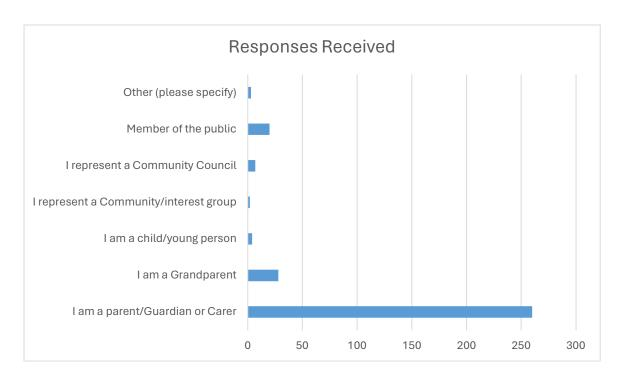
courts, better athletic facilities, toilets and better trails (walking and mountain bike). More spaces to sit and sheltered seating was suggested.



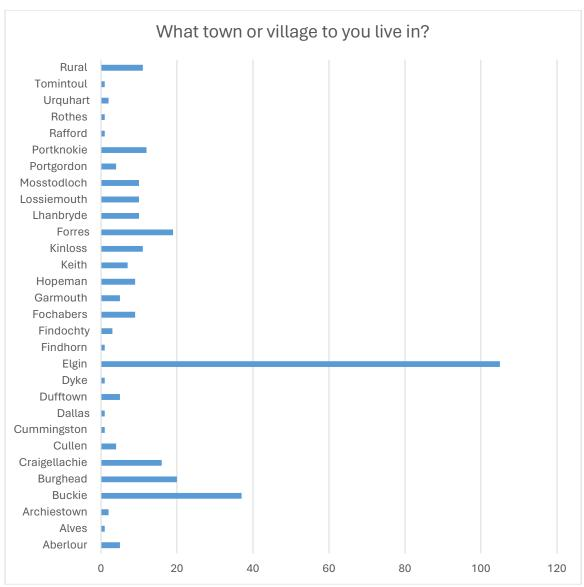


# Parents and Carers, Community Councils, and other Groups

An online survey was published in March 2024 to inform the PSA. This was promoted on the Council's social media and also emailed directly to Community Councils, groups working with children and ASN community/interest groups. A total of 325 response were received (although not all questions were answered by all respondees). The majority of these, 288, were from parents, grandparents, guardians and carers. Seven of the 17 Community Council's emailed provided a response.



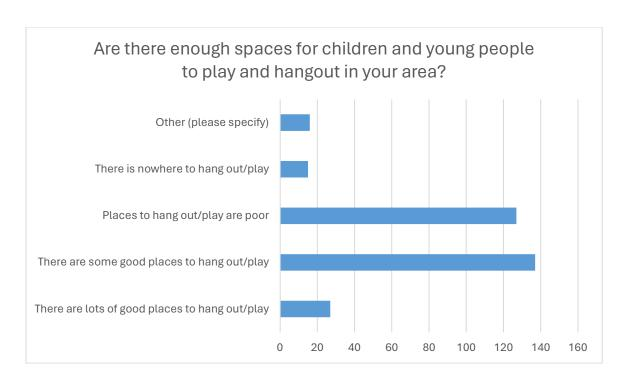
Responses were received from across Moray but over 100 of these were from Elgin.



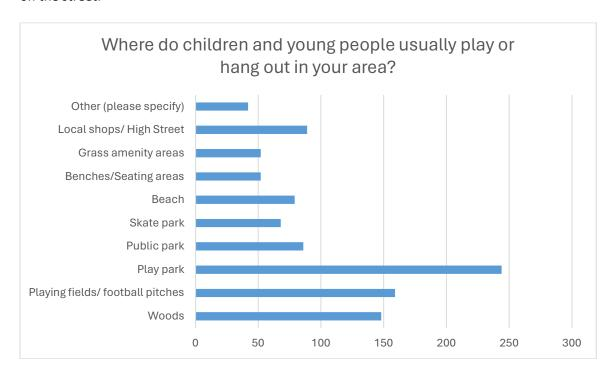
The survey found that 91% of those respondents considered local play provision to be very important to the overall development and wellbeing of children – rating this 5 very important on a scale of 1 to 5. No respondents considered this to be "not important" with the remaining responses scoring 3 or 4 on the scale of importance.

The survey asked if there were enough spaces for children and young people to hangout. The response found 42% considered there to some good places to hangout/play and 39% stated that places to hangout/play were poor. This suggest that the quality of spaces is an issue rather than the quantity.

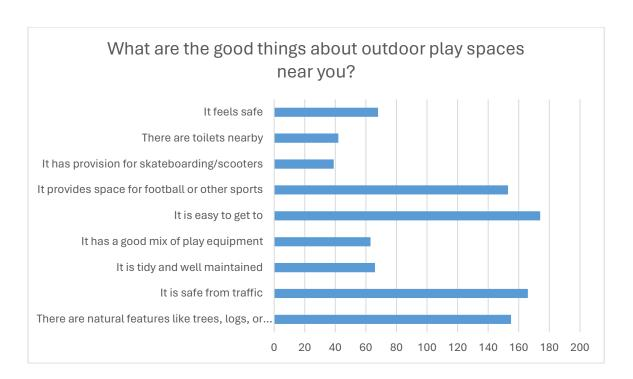
In the other category comments included that there were only grass areas, nothing for older children/young people, spaces were unsafe, nothing for disabled children and that parks were run down (vandalism, glass, broken and removed equipment).



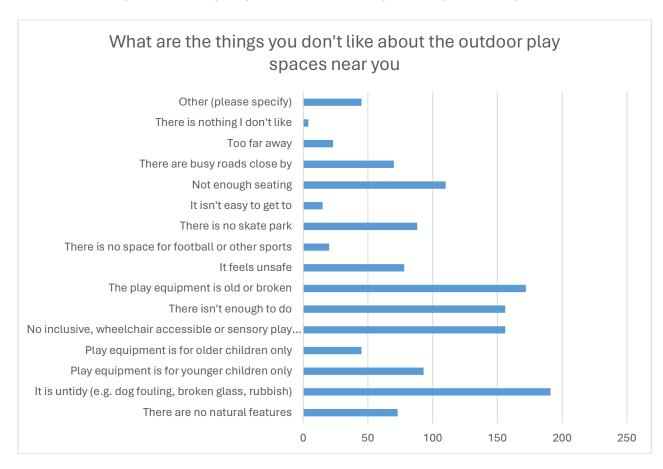
Playparks, woods, and playing fields were identified as place children and young people play/hangout. This correlates with what children and young people told us through other engagement. Other places identified in the survey include cemeteries, harbours, school grounds, and on the street.



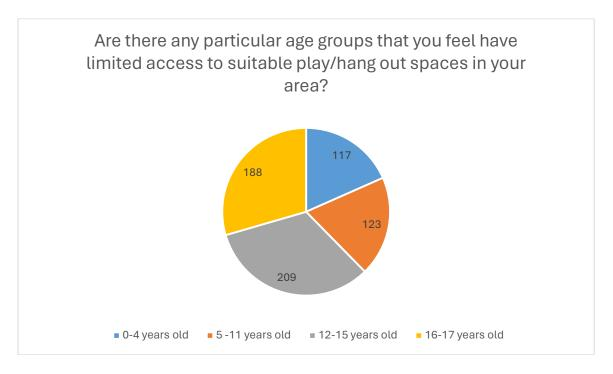
When ask to consider the good things about outdoor play spaces near them the most common response was that these were easy to get to, safe from traffic, the natural features and that there was space for football and other sports.



The things people most disliked about play spaces were the untidiness, old or broken equipment, the limited things to do and the lack of inclusive, wheelchair accessible or sensory play. The lack of nearby toilets or seasonal opening of toilets was specified in a number of responses. The lack of enclosed fenced spaces and the quality of surfaces was also specified by several responses.

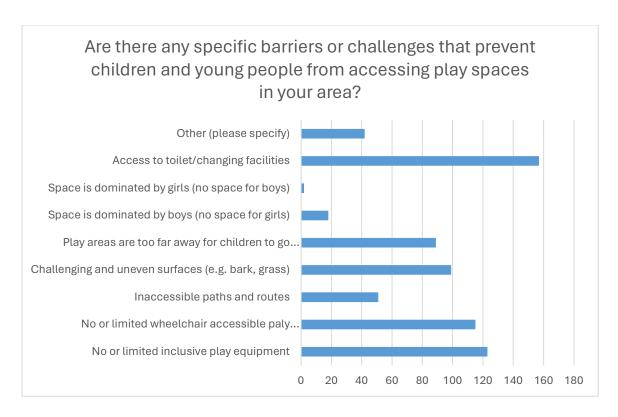


Responses highlighted that 12-15 and 16-17 years old had limited access to suitable play/hangout spaces. However, a significant portion of responses found this to be the case for 0–4-year-old and 5–11-year-olds.



A wide range of suggestions were submitted to the question about how children with additional needs could be supported in the design of play spaces. Suggestions included secure parks with fencing, more natural and sensory play (including sand, water, sensory gardens and musical play), large supportive seats for swings, floor level roundabout with seats, larger play equipment to support older children (or to fit parent), wheelchair accessible equipment, accessible play equipment so not all slides are accessible by ladder or net, the ability to play together with able siblings/friends, ensure that surfaces to equipment (particularly inclusive equipment) are good including path surfaces, kerbs and gates, signage (Makaton, disability visible/invisible awareness) and shelter. Toilet access and changing facilities were identified as being important.

The main barriers to play identified were access to toilet/changing facilities, no/limited inclusive play equipment and no/limited wheelchair accessible play. Challenging surfaces and the location of play spaces too far away to be accessed by children independently was also identified as barriers to play. Under "other" antisocial behaviour and bullying by young people was identified as a barrier to play. Busy roads and need for cycleways were identified as a barrier as was ground conditions (waterlogged). One respondent noted that "a culture that doesn't like to see older children hanging out or playing" was a barrier.



The most common response to what changes or improvements would you suggest to enhance play provision was replacing/updating play equipment and providing a greater range of equipment. Other suggestions and themes are set out below.

- Natural play including within woodlands and play trails along woodland/coastal routes.
- Imaginative and sensory play (including water, sand and music).
- More for older children/young people bike track, skate park, basketball court, benches for young people, goal posts and parkour.
- Dedicated play areas for babies/toddlers.
- Wheelchair accessible and inclusive play provision to support children with ASN.
- Playparks catering for wider range of age groups and needs.
- All weather MUGA/5 a side.
- Provision of larger play parks in new developments
- Undercover play areas (shelter and shading).
- More seating and picnic areas.
- Lighting and CCTV
- Providing different play experiences across a town so that could experience different things i.e. not having all play spaces the same.
- Outdoor gym equipment

	Site Detail:	s		Play Space Informa	ation				Play Space Condition			PSA Quali	ty Assessn	ment					Comments
											Condition								
Site Details	Site Name	Town	Ownership/ Management	Play Area Typology	Age Range	Key qualities and features	Level of Use	Condition description	Accessibility	Playability Score 2022	Score 2023	Location	Design	Physical Play	I Creative Play	Social Play	1	PSA Play Quality Value	
Site Details	Site Name	TOWIT	Ivianagement	Typology	Age Nange	Small park in heavily	Level of Ose	Older equipment with	Accessibility	30016 2022	2023	Location	Design	Flay	riay	Flay	Journal	r 3A Flay Quality Value	Potential for more natural
						landscaped sloping area to		signs of wear and											play to be incoporated
M/PS/AB/23/001	Taylour Court/Sellar Place	Aberlour	Moray Council	LAP	0-11	rear of housing.	Low	fading.	Playpark is on sloping grass.		2 Fair	(	5 3	3	4	0 2	2 1	Poor Play Value	making use of the slopes.
						Small equipped playpark			Playpark surfacing is bark with										
						close to housing. Set back from housing and below			raised permiter with no paths into play area. Slope to										Potential to improve
M/PS/AB/23/002	Allardyce Terrace	Aberlour	Moray Council	LEAP	0-11	road.	Medium	Good condition.	housing.	9	2 Fair	,	, ,	4	5	0 2	2 1	Reasonable Play Value	surfaces and accessiblity.
, , , , , ,	, , , , , , , , , , , , , , , , , , , ,		,																,
						Equipped play area set													
						within wider Alice Littler Park close to the centre of													
						Aberlour and attractive													
						landscaped setting of the													
						River Spey. The park has													
						open green space, a good													
						path network and			Playpark surfacing is bark in										Potential to improve surface
						benches/picnic areas. The park benefits of having		Older equipment with worn and tired	places with raised permiter.										and accessiblity. Potential to incorporate more inclusive
M/PS/AB/23/003	Alice Littler Park	Aberlour	Moray Council	Destination	0-11	parking and toilets nearby.	High	appearance.	Paths are generally whin style with steps on some routes.	11	8 Fair	,	, ;	7	7	3 2	2 2	Good Play Value	and senosry play.
, . 5/1, 25/ 555	rinec Erecer runk	710011001	ineray council	Jestination	<u> </u>	pariting and toneto nearby.	6	appearance:	Generally flat and links to					1	1	1		l coca riay value	and seriosity plays
									wider school playground. Play										
						School play ground with		Older equipment with	equipment is located in bark										
/ / / / /						play equipment located at	1	signs of wear and	pits at end of grass of playing				_		_				Opportunity to incorporate
M/PS/AL/23/001	Alves Primary School	Alves	Moray Council	LEAP	0-11	end of playingfields.	High	fading.	fields.		Fair		1	8	5	0 4	2 2	Good Play Value	natural and creative play.
									Playpark located close to										
								Limited play	entrance to playingfield but										
								equipment that is	accessed via uneven grass										Updated and greater age
						Small village space adjacent		dated. Surfaces	with no paths. Matting around	1									range of play equipment.
NA/DC/AD/22/004	The Discipantial	A	Other	LEAD	0.11	to playing field and pavilion.	N. d. a. alii aa	-	play equipment which is	11	7 0		, ,	_	_		1	Decemble Discovely	Surfaced paths to play
M/PS/AR/23/001	The Playing Field	Archiestown	Other	LEAP	0-11	Limited overlooking.	Medium	equipment removed.	deteriorating.	111	7 Poor	,	/  :	5	5	4	2 1	Reasonable Play Value	equipment.
									Playpark surfacing is bark with										
									raised permiter with no paths										
						Playpark to rear of bowling		Reasonable conditon	into play area. No surfaced										
/ / / / /	Burghead Recreation					club in wider recreational		but with worn and	paths to play area and steps				_		_				Potential to improve
M/PS/BG/23/001	Ground - St Aethans	Burghead	Moray Council	LEAP	0-17	space with football pitch.	Medium	tired appearance. Play equipment in	up from adjacent housing.	13	4 Fair	,	<del>'  '</del>	6	/	0 4	2 2	2 Good Play Value	surfaces and accessiblity.
								reasonable conditon											
								but set within											
						Small playpark within a		unmaintained and long											
						larger neighbourhood open		grass that was	No paths to play equipment.										
M/PS/BG/23/002	Sigurd Street	Burghead	Private	LAP	0-4	space with good views to coast.	Low	overgrown at time of visit.	Grass overgrown to extent this restricts access.	5			, ,	5	2		1	1 Poor Play Value	Maintenace of wider greenspace.
101/1-3/100/23/002	Siguru Street	Durgileau	riivate	LAF	0-4	coast.	LOW	Limited equipment but	restricts access.				<u>'                                    </u>	1	3	'	2 1	+ FOOI Flay Value	greenspace.
						Play equipment within		reasonable condition	Central location. With good										
M/PS/BG/23/003	Burghead Primary School	Burghead	Moray Council	LEAP	5-11	school grounds.	High	for age.	paths and surfaces.		Fair	(	5	7	3	1 7	2 1	Reasonable Play Value	
						Dlay area and and b													
						Play area enclosed by rear of housing. Attractive													
						mature trees with paths													
						through space. Range of		Older equipment with											
						play equipment for vareity			Play equipment set in bark										Play park renewal
M/PS/BK/23/001	Letterfourie Road/Netherha	Buckie	Moray Council	LEAP	5-11	of ages.	Medium	and fading.	surfacing with raised permiter	. 13	0 Poor		7	7	7	0 :	1 2	Good Play Value	programmed.
									Play equipment set in bark										
						Play space for younger age			surfacing with raised permiter										
						group in central open space		Equipment condition	No surfaced paths acrross										
M/PS/BK/23/002	Barhill Road West	Buckie	Private	LEAP	5-11	well overlooked by housing.	Medium	good.	grass to play area.			!	5 4	4	4	0 :	1 1	Poor Play Value	
						Mall and the second			Discourse in the second										
						Well overlooked fenced central space within housing			Play equipment set in bark surfcacing with raised										
						development. Limited range	1	Equipment in	perimeter. Whin style paths to										
M/PS/BK/23/003	Smirack Road	Buckie	Private	LEAP	0-11	of equipment.	Medium	reasonable condition.	play area.				5 8	8	7	0 2	2 2	Good Play Value	
						Playpark set within wider													
						park with pavilion and		Fauinmenting											
						football/cricket pitches. Play area located close to		Equipment in good condition with some											
						entrance with small amount		signs of fading and											
		Buckie	Moray Council	NEAP	0-15	of parking.	High	wear.	Play equipment set in grass.	12	3 Good			7	7	n .	2	Good Play Value	

Maud View McWilliam Crescent Play Park	Buckie	Private	LAP	0-4	Small play area suitable for younger children set within green space between housing.	Low	Equipment in reasonable condition.	Equipment has mat surface around but paths don't lead to this requiring access to be taken short distance over grass. Flat area.			6	6	3 1	2	18 Reasonable Play Value	
Jan Johnston Park Buckie	Ruskia	Moray Council	NEAD	5.15	· ·	1	Equipment in reasonable condition with some signs of	Climbing structure set in bark with rest of equipment in grass without surfaced paths	122	Good	Q	Q	8 2	2	28 High Dlay Value	Potential to improve surfaces and accessiblity.
Idii Joiliistoii Park Buckie	Бискіе	Ivioray Council	INEAP	2-12	courts appear unuseu.	півіі	graniti/vandalism.	to equipment.	133	Good	•	0	0 2	2	Zo nigii Play Value	surfaces and accessibility.
Well Road Buckie	Buckie	Moray Council	LEAP	5-15	Bright and colourful play park with fun range of equipment.	Medium	Space is not well overlooked and there are signs of vandalism/anti social behaviour. Equipment generally in good condition with reparis required to slide.	Set in grass with no paths.	135	Good	6	7	7 0	2	22 Good Play Value	Replacement slide to be provide as part of play park renewal programme.
Buckpool Harbour	Buckie	Moray Council	LEAP	0-11	Attractive open space with strong coastal character. Includes a range of equipment set within shaped landform that provides some shelter. Flat kickabout space.	Medium	Equipment in good condition.	Some equipment set within bark with the rest level grass mat. No paths to play equipment. Landform could be barrier to access for mobility impaired.	136	Good	7	5	8 2	2	24 Good Play Value	
Merson Park	Buckie	Moray Council	LEAP	0-11	Merson park has strong focus for sport, particularly football. Linear playpark alongside playing fields. Range of equipment suitable for toddler with more challenging climbing for older children.	Medium	Some equipment removed at time of site visit.	Acess to play area is across grass.	134	Fair	4	5	5 0	1	15 Poor Play Value	No bench provision.
The Meadows	Ruckia	Privata	LAD	0-11	Small enclosed play area in housing development with limited equipment.	Medium	Equipment in reasonable conditon. Fencing in poorer	No surfaced paths to play area. Equipment set within			5	4	5 0	2	16 Poor Play Value	
					School play ground. Some natural equipment for balance/agility and		Equipment showing	Some play equipment set		Poor	5	7	6 2	2		
					Play area part of wider playing field with play equipment located to rear		Equipment in reasonable condition with some signs of	Play equipment set within bark with raised perimiter. No								
Orchard Road/Seafield	Buckie	Private	LEAP	0-11	of primary school.  Well overlooked toddler play park within small open space in housing development. Landscaping limited to some grass and trees.	Medium	Equipment in good new condition.	Surfaced path to playpark entrance only.	134	rair	6	6	3 0	1	16 Poor Play Value	
															11.00	
Clochan Hall	Clochan	Other	LEAP	0-11		Medium	condition.	No paths to playpark.	109	Good	5	7	6 0	1	19 Reasonable Play Value	
Cardhu Distillery Play Area	Cardhu	Other	LEAP	0-11	Well overlooked playing field with play equipment limited to a swing set.	Low	Paint peeling in places.	No paths to play equipment.	76	Fair	7	4	3 0	1	15 Poor Play Value	
Playing fields Logie Drive	Cullen	Moray Council	NEAP	0-11	Large playingfield with pavilion close to housing and caravan park. Play area located on edge of site with fencing to the road edge.	High	Play equipment in good condition.	No surfaced paths to play equipment. Equipment set within bark with raised perimeter.	135	Good	7	6	7 0	2	22 Good Play Value	Potential to improve surfaces and accessiblity.
	Crescent Play Park  lan Johnston Park Buckie  Well Road Buckie  Buckpool Harbour  Merson Park  The Meadows  Cluny Primary School  Portessie Playing Field  Orchard Road/Seafield Circle  Clochan Hall  Cardhu Distillery Play Area	Crescent Play Park   Buckie	Ian Johnston Park Buckie   Buckie   Moray Council	Ian Johnston Park Buckie   Buckie   Moray Council   NEAP	Ian Johnston Park Buckie   Buckie   Moray Council   NEAP   S-15	Maud View McWilliam Crescent Play Park  Buckie  Private  LAP  O-4  Well equipped park for variety of ages with kick about space. Located centrally close to school. Well used skate park. Termis centrally close to school. Well used skate park. Termis centrally close to school. Well used skate park. Termis courts appear unused.  Moray Council  LEAP  S-15  Buckie  Moray Council  LEAP  S-15  Buckie  Moray Council  LEAP  O-11  Merson park has strong for equipment set within shaped landform that provides some shetter. Plat kickabout space.  Merson park has strong for equipment set within shaped landform that provides some shetter. Plat kickabout space.  Merson park has strong for equipment set within shaped landform that provides some shetter. Plat kickabout space.  Merson park has strong for equipment set within shaped landform that provides some shetter. Plat kickabout space.  Merson park has strong for equipment set within shaped landform that provides some shetter. Plat kickabout space.  Merson park has strong for equipment set within shaped landform that provides some shetter. Plat kickabout space.  Merson park has strong for equipment set within shaped landform that provides some shetter. Plat kickabout space.  Merson park has strong for equipment set within shaped landform that provides some shetter. Plat kickabout space.  Small enclosed play area in housing development with more challenging climbing for older children.  Small enclosed play area in housing development with more challenging climbing for older children.  Merson park  Buckie  Moray Council  LEAP  O-11  Merson park park of wider playing field with play equipment content to rear of primary spath play park within small open space; in housing initied to some grass and trees.  Cardhu Distillery Play Area  Cardhu Distillery P	Natural View McWilliam Crescent Play Park  Buckie  Moray Council  NEAP  O-1  Buckino Harbour  Buckie  Moray Council  LEAP  O-1  Buckinot Harbour  Buckie  Moray Council  LEAP  O-1  Buckinot Park  Buckie  Moray Council  LEAP  O-1  Buckinot Speed Indirem set within gree of equipment.  Medium  Merson Park  Buckie  Moray Council  LEAP  O-1  Buckinot Speed  Moray Council  LEAP  O-1  Buckinot Speed  Medium  Merson Park  Buckie  Moray Council  LEAP  O-1  Buckinot Speed  Medium  Merson Park  Buckie  Moray Council  LEAP  O-1  The Meadows  Buckie  Moray Council  LEAP  O-1  Buckinot Speed  Moray Council  LEAP  O-1  School play ground. Some natural equipment with limited equipment with limited equipment with limited equipment.  Fire Meadows  Buckie  Moray Council  LEAP  O-1  The Meadows  Buckie  Moray Council  LEAP  O-1  School play ground. Some natural equipment with limited equipment.  Fire Meadows  Buckie  Moray Council  LEAP  O-1  Curry Primary School  Buckie  Moray Council  LEAP  O-1  And The Meadows  Buckie  Moray Council  LEAP  O-1  Play area part of wider  play park within small open speed and part equipment thin grounds of primary school  High  Medium  Well overlooked play gras in housing development under thin grounds of run within small open speed run housing development.  High  Well overlooked play gras and Medium  Well overlooked playing field with play equipment thin grounds or turn britange in the under the park gray equipment thin grounds or turn britange in the under the park playing field with play equipment thin gr	Maud View McWilliam Crescent Pily Park  Buckle  Private  AP  AP  AP  AP  AP  AP  AP  AP  AP  A	Social play and suitable for whithin the process of the play of th	Data play are subtable for purpose of this even will the purpose of the purpose o	Small play may a valide for young collabor set within press species pressed.  Octaviant Payrians  Buside  Metale  Meta	Season Register State Season S	Social Services and Health for Control Flyar Residence an	Leader fly year.    Market time Motified   Ma	Description of Public Control of Market Country   1944   1945   1	Comparison of the Comparison

		_																	
						Playpark area within school													
NA/DC/CL/22/002	C. Hara Belancia Calanda	6.11.		1545	- 44	grounds. School ground	8 4 x 42 x x	Play equipment in	Butha ta an in and		F	_		_ ا			22	Cond Blookel	
M/PS/CL/23/003	Cullen Primary School	Cullen	Moray Council	LEAP	5-11	tarmac and grass.	Medium	reasonable condition.	Paths to equipment.		Fair	/	8	5	0		22	Good Play Value	
						Playpark close to coastal			Blay aguinment within hard										
						path with slide utiltising			Play equipment within hard standing area with matting										
						Ι'		Dlay aguinment in	1										Partonial to improve access
NA/DC/CNA/22/001	Convious Bond Bloss Area	Cumminastan	Maray Council	LEAP	0.11	coastal slope. Parking and toilets close by.	Medium	Play equipment in good condition.	around play equipment. No surfaced path to hardstanding.	120	Good	_	_		ا	اد	25	Good Play Value	Portenial to improve access
IVI/P3/CIVI/23/001	Seaview Road Play Area	Cummingston	Moray Council	LEAP	0-11	Play area on Speyside Way	Iviedium	good condition.	surfaced path to hardstanding.	130	Good	0	/				25	Good Play Value	to hardstanding area.
						and adjacent to tennis		Play equipment in	Play equipment set within										
						pavilion. Good range of		mixed conditon with	bark with raised perimiter. No										Potential to improve
M/PS/CR/23/001	Tennis Courts Craigellachie	Craigellachie	Other	LEAP	0-11	equipment	Medium	some paint peeling.	paths to play equipment.	125	Good	6	8	5	٥	2	21	Reasonable Play Value	surfaces and accessiblity.
14171 37 614 237 661	Termis courts craigenaeme	craigenaeme	Other	LET II	10 11	equipment	iviculum	Some pame peemig.	patris to play equipment.	123	0000			<u> </u>				Theasonable Flay Value	surfaces and accessioney.
						Playpark tucked away to													
						rear of housing with access													Potential to improve
						restricted to narrow paths													surfaces and accessiblity.
						between housing. Play area		Play equipment in	Play equipment set within										Potential for more
M/PS/CR/23/002	Brickfield Craigellachie	Craigellachie	Moray Council	LEAP	0-11	fenced.	Medium	good condition.	grass.	131	Good	6	7	5	o	2	20	Reasonable Play Value	planting/landscaping.
, , , , , , , , , , , , , , , , , , , ,	0.000							0											γ ο Β, ο ο ο ο γ
						Play area within grounds of													
						Dallas Institute. Set within													
						attractive surroundings with			Play equipment set within										
						good range of play		Play equipment in	grass areas with matting										
M/PS/DA/23/001	Houldsworth Institute	Dallas	Other	LEAP	0-11	equipment.	Medium	reasonable condition.	around equipment.	119	Fair	7	7	7	2	2	25	Good Play Value	
						Playarea to side of wider			Sloping site. Play equipment										
						playing field that is also			with grass matting. Paths do										
	Hill Street/Mortlach Playing	1				used for local events. Play		Play equipment in	not provide access to play										Potential to improve
M/PS/DF/23/001	Field	Dufftown	Moray Council	NEAP	0-11	area on a slope.	High	reasonable condition	equipment.	132	Fair	7	6	7	1	1	22	Good Play Value	surfaces and accessiblity.
						Recently upgraded play park													
						with wide range of			Toddler park has colourful										
						equipment for range of ages			matting. No paths to play										
						and abilities. Set within			equipment which are set										Potential to improve
/ / / /						wider open space with pitch		Play equipment in	within grass with some areas			_							surfaces and accessiblity to
M/PS/DF/23/003	Tinniver Playing Field	Dufftown	Moray Council	LEAP	0-15	and bowling club adjacent.	High	good condtion.	sloping.	153	Good	/	/	8	1	- 4	25	Good Play Value	some equipment.
								Generally reasonable											
						Expansive playing field with		condition with climbing											
						climbing frame, swings and		frame appearing more	1										
M/PS/DK/23/001	Dyke Primary School	Dyke	Moray Council	LEAP	0-11	climbing/rope course.	Medium	worn.	slope down to equipment.		Fair	7	٩	7	2	2	27	High Play Value	
14171 37 514 237 001	Dyke i illiary school	Букс	ivioray council	LET II	10 11	ciiiibiig/rope edurse.	iviculani	Worm	Stope down to equipment.		1 011	<u> </u>						riigii riay valae	
						Play area with good range			No paths to equipment. At										
						of equipment to rear of			time of site visit grass was long										
						rural village hall adjacent to		Play equipment in	and overgrown restricting										Potential to improve access
M/PS/DM/23/001	Drummuir Playing Field	Drummuir	Moray Council	LEAP	0-11	playing field.	Low	reasonable condtion.	access for mobility impaired.	129	Fair	7	6	5	0	1	19	Reasonable Play Value	and entrances to park.
, , , ,, , , ,	7 0					' '			7 1. 22.									.,	
						Small park with brightly													
						coloured equipment in													
						corner of wider			Play equipment set within										
						playing/recreational			bark with raised perimeter.										Potential to improve
	Recreational Ground Play					ground. Close to village and		Play equipment in	Access to play over grass areas										surfaces and accessiblity
M/PS/DU/23/001	area Duffus	Duffus	Moray Council	LEAP	0-17	on path to village hall.	Medium	good condtion.	with no direct paths.	128	Good	5	8	5	0	2	20	Reasonable Play Value	Opportuntiy for natural play.
						Small fenced play area with		Play equipment in											
						range of brightly coloured		mixed condition with											
						equipment. Set within		some older equipment	Accessed by good path										Some double of equipment
						neighbourhood with good		looking worn and	network with play space a										so when replaced greater
M/PS/FI /23/001	Bremner Drive Play Area	Elgin	Other	LEAP	0-11	surrounding path links.	Medium	faded.	level surface.			5	6	6	0	2	19	Reasonable Play Value	variety could be introduced.

M/PS/EL/23/002	Cooper Park	Elgin	Moray Council	Destination		Cooper Park is the key central space and focus of recreation for Elgin with a strong history having been gifted to the town. Play park provides a reasonable range of play equipment for a variety of ages. The park includes facilities such a a skate park, toilets, library, tennis courts and bowling club. Parts of the park, for example the former pitch and put, provide for more creative play.		including tourists the range and quality of play equipment could	Play park accessed via good path network. Toddler play area is bark with high raised step to access this. Other play equipmetn is also set within bark with raised perimter restricting access.  Set within bark with raised	146	i Fair	7	8	9	2	2 2	8 High Play Value	Opportunity to create a destination that reflects the importance of the space and caters for a greater range of abilities.  Opportunity to improve perception of saftety by
						Play area on edge of		reasonable conditon	perimeter. Path netowrk does									fencing space. More
M/DC/EL/22/002	Glassgreen Playspace	Flain	Private	LEAP	1	housing estate relatively flat	Medium	with signs of ageing and wear.	not connect directly to play space.			ا ا	6	7			0 Reasonable Play Value	landscaping to wider open
	Bisset Beat/Balvenie Park	Elgin  Elgin	Private  Private	LEAP	0-11	Small play park in central green space within housing development. Play equipment for younger children.  Play park within housing development. Well overlooked and largely for	Medium	Play equipment in good condition. Play equipment in good condition with signs of wear and fading.	Set within bark with raised perimeter. Path netowrk does not connect to play space.  Set within bark with raised perimeter. Path netowork connects to edge of bark.			6	7	7	0	1 2	Reasonable Play Value  Reasonable Play Value  Reasonable Play Value	space.
						Small neighbourhood park in square surrounded by houses. Managed by Minstry of Defence. Good range of equipment offering variety of play experiences with some space for		Play equipment and surfaces in very good	Quiet surrounding streets with dropped kerbs. Good level									
M/PS/EL/23/006  M/PS/EL/23/007		Elgin	Other	LEAP		Imaginative play.  Small neighbourhood park with planting surrounding. Poorly maintained with play equipment fenced off on site visit and signs of vandalism. Managed by Minstry of Defence.	Medium		Playpark on a slope. Some entrances have steps but alternative barrier free access available.			8		7	0		5 Good Play Value 4 Poor Play Value	
M/PS/EL/23/008	Ferrier Terrace	Elgin	Moray Council	LEAP		Small play park well overlooked by housing. Small range of equipment with larger climbing structure for older children.	Medium	Reasonable condition but signs of wear and equipment has been removed.	Set within bark with raised perimeter. Path netowrk does not connect to play space with area around play park steeply sloping grass		Fair	4	5	6	0	1 1	6 Poor Play Value	Potential to improve surfaces and accessiblity.
	Spynie Brae Play Area	Elgin	Other	LEAP		Very attrractive play area with bright coloured surfaces. Includes sensory panels with games and outdoor gym. Managed by Minstry of Defence.	Medium		Good paths and surface.			8	9	7	1		7 High Play Value	
M/PS/EL/23/011	Myreside Circle	Elgin	Other	LEAP		Play area in green space to rear of housing. Very attractive with bright colours and a good range of varying equipment catering for a good age range. Bright coloured wet pour.		Very good condition.	Good paths and surface.			8	9	7	1	2 2	7 High Play Value	

		1															
M/PS/EL/23/012	McIntosh Drive	Elgin	Moray Council	LAP	0-11	Small play area that sits within a grassed amenity area close to woodland edge. Very limited range of play equipment.	Low	Reasonable condition but signs of wear and aged appearance.	Access over grass.	109	) Good	7	3	4 0	1	15 Poor Play Value	Consider function of space and its relationship to nearby M/PS/EL/23/013 Ardgilzean Place/Brumley Brae.
	Ardgilzean Place/Brumley					Small park set in green space to rear of housing.		Reasonable condition but signs of wear and									Consider function of space and its relationship to nearby M/PS/EL/23/012
	Brae	Elgin	Moray Council	LAP	0-4	Limited range of equipment	. Low	aged appearance.	Access over grass.	93	Good	3	3	4 0	1	11 Poor Play Value	McIntosh Drive.
						Large open space with play area and kickabout area. Set apart from and across road	t	Good condition with signs of ageing and	Some equipment set within bark with the rest level grass mat. No paths to play								
M/PS/EL/23/014	Mayne/Bilbohall Park	Elgin	Moray Council	LEAP	0-11	from housing development.	Medium	wear.	equipment.	130	Good	7	7	7 0	2	23 Good Play Value	
M/DS/EL/22/04E	Croonwards Dlayspage	Elain	Maray Cauncil	LEAD	0.11	Play area close to but not within Greenwards Primary School with good range of	High	Good condition with signs of ageing and	Some equipment set within bark with the rest level grass mat. No paths to play	120	) Fair	0		7 1		22 Cood Dlay Volvo	
M/P5/EL/23/015	Greenwards Playspace	Elgin	Moray Council	LEAP	0-11	equipment.	High	wear.	equipment.	128	Fair	8	ь	/ 1	1	23 Good Play Value	
M/PS/EL/23/016	South Lesmurdie	Elgin	Moray Council	LEAP	0-11	Small play park set in sloping open green space close to dense housing development but distant from roads/traffic.	Medium	Reasonable condition but signs of wear and aged appearance.	Playpark surfacing is bark with raised permiter with no paths into play area. Slope to housing.	128	3 Fair	3	4	7 0	1	15 Poor Play Value	Potential to improve surfaces and accessibility.
						Small play park suitable for young children set in fenced green space between Newmill Road and housing		Equipment in good	Play equipment set within grass. No surfaced paths to								Potential for greater natural
M/PS/EL/23/017	Kingsmill Playspace	Elgin	Moray Council	LAP	0-4	so well overlooked.	Low	condition.	play equipment.	109	Good	8	5	5 0	1	19 Reasonable Play Valu	le landscaping.
M/PS/EL/23/018	Linkwood Playingfield	Elgin	Private	LEAP	0-4	Small unfenced play area close to shops and services at Thornhill and in close proximity to playing pitches. Limited range of equipment so suitable for younger children only.	1	Reasonable condition but signs of wear and aged appearance.	Play equipment set within bark. No surfaced paths to play area/equipment.			6	1	4 0	1	12 Poor Play Value	Expand range of equipment. Improve accessibility.
M/PS/EL/23/019	Posailsa Placa	Flain	Private	LAP	0-4	Very small playspace with very limited equipment. Suitable for very young children only.	Low	Older wooden equipment with signs of wear and fading.	Play equipment set within bark.			5	5	4 0	2	16 Poor Play Value	
	Thornhill Estate East -	Elgin				Play park close to but not within grounds of New Elgin Primary school. Range of equipment for varying abilities. Houses back onto		Reasonable condition with signs of ageing	Play equipment set within grass. Surfaced footpath through playpark but not too	422	) Fair		9	7			
M/PS/EL/23/020	School/Dyke Walk	Elgin	Moray Council	LEAP	5-17	the playpark. Play area set within wider	Medium	and wear.	equipment.	132	Pair	8	8	/ 1		26 Good Play Value	
M/PS/EL/23/021	Doocot Park	Elgin	Moray Council	NEAP	0-17	neighbourhood park that includes football pitches. Good range of play equipment for wide age range.	High	Reasonable condition but signs of wear and aged appearance.	Play equipment set within bark areas contained by raised wooden edge. Play area is set within area of hardstanding. Park close to busy roads.	141	l Fair	7	8	8 0	2	25 Good Play Value	
7. 5, 15, 20, 021						6		- S Phon. dilect		14.							
M/PS/EL/23/022	Thornhill Central	Elgin	Moray Council	LAP	0-4	Small play area surrounded by housing with limited play equipment. Accessed through narrow paths between houses.	1	Older equipment with signs of wear and fading.	Surfaced area and paths around play equipment.	91	L Fair	6	2	3 0	0	11 Poor Play Value	Consider function of space and its relationship to nearby M/PS/EL/23/020 Thornhill Estate East - School/Dyke Walk. Potential opporunity for natural play.
M/PS/EL/23/023	Marleonfield Play Area	Elgin	Private	LEAP	0-11	Small fenced play area with limited range of equipment. Located at end of key access to neighbourhood.		Reasonable condition but signs of wear and ageing.	Play equipment set within bark with surfaced path to gated entrance.			6	4	5 0	1	16 Poor Play Value	
M/PS/EL/23/024	Bain/McMillan Avenue	Elgin	Private	LEAP	0-15	Play area set at one end of wide open green space. Currently fenced off.	Medium	Equipment currently fenced off.	Paths to play area. Play equipment fenced off but set within bark.			4	5	6 0	1	16 Poor Play Value	Playpark to be moved and replaced when housing development progressess.

						Play area set within open			Main play strucutre set within									
						greenspace that connects			bark with step down from									
						through housing forming		Older equipment with signs of wear and	surrounding grass area. Swings set in grass. No surfaced paths									
M/PS/EL/23/025	Manitoba	Elgin	Moray Council	LEAP	0-11	square. Provides a range of equipment.	Medium	fading.	to equipment	122	Fair	6	5	6	0	2 1	9 Reasonable Play Value	
, , , , , ,			, , , , , , ,														1	
						Dia de de de de			Play equipment set within									
						Play area overlooked by houisng offering good range			bark with raised timber ridge around edge. No surfaced									
M/PS/EL/23/026	Stonecrosshill Elgin	Elgin	Other	LEAP	0-15	of equipment .	High	Good condition.	paths within or to play area.		Good	6	8	7	1	2 2	4 Good Play Value	
						Well equipped play area located to the rear of			Play equipment set within brightly coloured wet pour. Lit									
M/PS/EL/23/027	Reynolds Crescent	Elgin	Other	LEAP	0-15	housing.	Medium	Good conditon.	paths to play area.			6	8	7	2	2 2	5 Good Play Value	
, , , , , ,	-,																, , , , , , ,	
						Fenced play area set within												
						wider green space overlooked by housing.		Signs of wear and tear	Play equipment set with bark with raised wooden edge									
						Good range of equipment		with vandalism	containing this. Paths into									
M/PS/EL/23/028	Pinefield	Elgin	Moray Council	LEAP	5-15	including for older children.	Medium	evident.	fenced area.	118	Fair	6	5	8	0	1 2	0 Reasonable Play Value	
						Vancanall farand alarman		O	Diamanian and mainly in hand									
						Very small fenced playspace suitable for toddlers with		some signs of	Play equipment mainly in bark with bouncer on grass.									
M/PS/EL/23/029	Kintrae Crescent	Elgin	Private	LAP	0-4	limited range of equipment.	Low	weathering.	Surfaced path into play area.			6	5	5	1	1 1	8 Reasonable Play Value	
						Small play area with limited range of equipment to rear		Older equipment with	Play equipment in bark with									
						of housing accessed via		signs of wear and	raised timber edge. Good									
M/PS/EL/23/030	Calcots Crescent	Elgin	Private	LAP	0-11	narrow lit path.	Medium	fading.	surfaced path to play area.			6	4	7	1	2 2	0 Reasonable Play Value	
						Fenced play area with												
						reasonable range of equipment. Limited		Reasonable conditon	Play equipment on matting									
						overlooking given corner		with signs of wear and	and accessed via paved									
M/PS/EL/23/031	Beechfield Road	Elgin	Moray Council	LAP	0-11	location.	Medium	fading.	surfaces.	121	Good	6	5	6	0	1 1	8 Reasonable Play Value	
																		Consider function of space in relation to other spaces
						Small play park at the end												nearby and consider
						cul de sac with small range		Old equipment with	Play equipment located within									opportunties for natural
M/PS/EL/23/032	Thornhill Estate West	Elgin	Moray Council	LAP	0-11	of equipment.	Medium	signs of weathering.	grass. No surfaced paths.	82	Fair	5	2	3	0	0 1	0 Poor Play Value	play.
								Some equipment										
						Play area within large open		removed at time of site										
						space. Large climbing		visit. Remaining										
						structure with slide but otherwise limited		equipment in reasonable condition	Climbing structure set in bark with rest on grass without									Wider space has
M/PS/EL/23/033	Seafield (Brodie Drive)	Elgin	Moray Council	LEAP	5-15	equipment.	Medium	with signs of wear.	surfaced paths to equipment.	110	Fair	7	5	5	0	1 1	8 Reasonable Play Value	opportunties for planting.
						Toddler play area on small open space within		Good condition with signs of ageing and	Play equipment set within bark. Surfaced path to edge of									
M/PS/EL/23/034	Gleneagles Drive	Elgin	Private	LAP	0-11	residential development.	Medium	wear.	bark pit.			5	6	7	1	1 2	0 Reasonable Play Value	
																	,	
						Fenced play park well		Good condition with	Play equipment set within									
						overlooked by surrounding housing with small range of		signs of ageing and wear. Some equipment	bark or grass. Good surfaced path through play area but									
M/PS/EL/23/035	Duffus Crescent	Elgin	Private	LEAP	5-11	play equipment.	Medium	removed.	not to equipment.			6	6	6	0	1 1	9 Reasonable Play Value	
						Grassed area to rear of												D. 1
						housing. Play equipment limited to a basketball		Poor condition,	Grass area accessed through paths leading from quiet									Review space in context of neighbouring play
M/PS/EL/23/036	Hardhillock Avenue	Elgin	Other	LAP	5-11	hoop.	Low	equipment removed.	roads.			5	1	2	0	0	8 Poor Play Value	opportunties.
						Play area within school												
						grounds with range of colourful equipment for a												
						variety of ages. Access												
	Greenwards Primary School					resrticted during school		Signs of ageing and	Play equipment located on									Replacement of equipment
M/PS/EL/23/038	Play Area	Elgin	Moray Council	LEAP	5-11	hours.	High	wear.	wet pour.		Fair	5	8	7	0	1 2	1 Reasonable Play Value	programmed.
						Play area within school grounds with range of												
						wooden equipment for a												
						variety of ages. Basket ball												
						hoops and green spaces.		Reasonable condition	Play equipment located on									
M/PS/EL/23/039	West End Primary School	Elgin	Moray Council	LAP	5-11	Access restricted during school hours.	High	with signs of ageing and wear.	wet pour within tarred playground.		Fair	6	6	2	1	2 1	7 Reasonable Play Value	
,,,, 000	and a serious	10			1	,	1		10			, J	-	-	-1		The state of the s	

						Play area within school										
						grounds with good range of										
						play equipment. Access		Reasonable condition	Play equipment located within							
						restricted during school		with signs of ageing	grass and within tarred							
M/PS/EL/23/040	New Elgin Primary School	Elgin	Moray Council	LAP	5-11	hours.	Medium	and wear.	playground.	Fair		6 5	8 3	1	23 Good Play Value	
						Play equipment within										
						school grounds. Small play										
						set with slide fenced off.										
						Wooden agility play										
						equipment. Access		Descenable condition	Favinment surrounded by							
						restricted during school hours and not well		Reasonable condition signs of age and	Equipment surrounded by grass mats. No surfaced paths							
M/DS/EL/23/042	Bishopmill Primary School	Elgin	Moray Council	LEAP	0-11	overlooked.	Medium	wearing.	to	Fair		7 7	5 0	2	21 Reasonable Play Value	
IVI/F3/EL/23/042	Bishophilii Primary School	Eigiii	IVIOLAY COULICII	LEAF	0-11	overlookeu.	ivieululli	wearing.	10	Fall		<del>'  ' </del>	3 0		21 Reasonable Flay Value	
						Well overlooked fenced play	,									
						park in attractive			Surfaced path to gated							
						landscaped setting. Provides			entrance only. Grass matting							
	Birse Park/Nasmith					a good range of equipment			around play equipment which							
M/PS/EL/23/043	Crescent	Elgin	Private	LEAP	0-11	for size with seating.	Medium	Good new condition.	has lifted in places.			7 7	6 1	2	23 Good Play Value	
															,	
						Well overlooked small play										
						park with good range of										
M/PS/EL/23/044	Fyvie Green	Elgin	Private	LEAP	0-11	wooden play equipment.	Medium	Good new condition.	Set within grass.			7 7	7 1	1	23 Good Play Value	
									Accessed over grass with grass							
									mats around equipment.							
						Small play park serving new			Good surfaced paths around							
M/PS/EL/23/045	Jasmine Drive	Elgin	Private	LEAP	0-11	housing development	Low	Very good	edge of play area.			7 6	6 0	1	20 Reasonable Play Value	
						Small brightly coloured play										
/ / / /						park with good level of										
M/PS/EL/23/046	Elgin Sport Centre	Elgin	Private	LEAP	0-11	inclusive play equipment.	High	Very good	Wet pour surfaces			6 5	5 1	2	19 Reasonable Play Value	
						Small play area on edge of		Older continuent with								
						housing with limited play equipment. Well		Older equipment with signs of wear and	Daths to play occioment							
M/DS/EC/23/001	Milnecroft Play Area	Fochabers	Private	LAP	0-11	maintained green space.	Low	fading.	Paths to play equipment. Sloping site.			6 4	3 0	1	14 Poor Play Value	
101/1-3/1-0/23/001	IVIIIIecroft Flay Area	Tochabers	Filvate	LAF	0-11	maintained green space.	LOW	laulig.	Stophing site.			0 4	3 0		14 FOOI Flay Value	
						Play park set close to playing field, tennis courts and public toilets (seasonal opening). Good range of equipment for variety of ages and fenced from road.		Reasonable condition with signs of age and wear. Gym equipment	Play equipment set within bark with raised bark around. No path to play equipment							
M/PS/FC/23/002	Fochabers Playing Field	Fochabers	Moray Council	NEAP	0-17	Outdoor gym equipment.	High	good condition.	(grass).	141 Fair		8 8	9 0	2	27 High Play Value	
									L							
						Play park set in sloping grass		Good condition with	Play equipment set within							
						field to rear and side of		signs of age and wear.	bark pits. Paths to play							Potential to improve
M /DC /ED /22 /004	To south of Morvern	Final a aba.	Manau Caurail	LEAD	0.15	houses. Play equipment for	N. d. a. alii	Surrounding surfaces	equipment but maintenance	126 6-4		ا دا	7			surfaces and incorporate
M/PS/FD/23/001	Crescent	Findochty	Moray Council	LEAP	0-15	older children.	Medium	require maintenance.	required.	126 God	od	4 6	/ 0	1	18 Reasonable Play Value	benches/seating.
						Play park beside playingfield and tennis courts. Good										
						variety of bright play										
M/PS/FH/23/001	Findhorn Playing Field	Findhorn	Other	LEAP	0-17	equipment.	High	Reasonable conditon.	Play equipment in bark.	138 Fair		7 8	8 0	2	25 Good Play Value	
,. 5/11/25/001		anom			J 1/	Small play area with limited		Reasonable condition		230 1 811				-	25 5550 Flay value	
						range of basic play		with signs of wear and	Play equipment in grass. No							
M/PS/FR/23/001	Forbeshill Playspace	Forres	Moray Council	LEAP	5-11	equipment.	Medium	fading.	paths to equipment.	120 God	od	7 6	4 0	1	18 Reasonable Play Value	
, ., ., ., _5, 552	1,,,,,,,,,,,,,,,,,,,,,,,,,,,,,,,,,,,		, 552			Play park with limited		Reasonable conditon	1-	220,500						
								with signs of wear and								
						equipment set within wider		With Signs of Wear and								
M/PS/FR/23/002	Bogton Road Park	Forres	Moray Council	LEAP	0-11	landscaped area.	Medium	fading.	Play equipment in grass.	106 God	od	8 6	5 0	1	20 Reasonable Play Value	
M/PS/FR/23/002	Bogton Road Park	Forres	Moray Council	LEAP	0-11		Medium	_	Play equipment in grass.	106 God	od	8 6	5 0	1	20 Reasonable Play Value	Opportunity to create a
M/PS/FR/23/002	Bogton Road Park	Forres	Moray Council	LEAP	0-11		Medium	_	Play equipment in grass.	106 Goo	od	8 6	5 0	1		Opportunity to create a destination that reflects the
M/PS/FR/23/002	Bogton Road Park	Forres	Moray Council	LEAP	0-11	landscaped area.	Medium	_	Play equipment in grass.	106 Goo	od	8 6	5 0	1		
M/PS/FR/23/002	Bogton Road Park	Forres	Moray Council	LEAP	0-11	Play area set within central public park with toilets and parking. Fenced play area	Medium	fading.	Play equipment in grass.  Play equipment set within	106 God	od	8 6	5 0	1		destination that reflects the importance of the space and caters for a greater range of
M/PS/FR/23/002 M/PS/FR/23/003		Forres Forres	Moray Council  Moray Council	LEAP Destination	0-11	Play area set within central public park with toilets and	Medium Medium	fading.  Good conditon with	Play equipment set within bark.	106 God		8 6	5 0 6 1	2		destination that reflects the importance of the space and
						Play area set within central public park with toilets and parking. Fenced play area for younger children with		fading.  Good conditon with signs of wear and	Play equipment set within bark. Play equipment set with bark			8 6	5 0 6 1	2		destination that reflects the importance of the space and caters for a greater range of
						Play area set within central public park with toilets and parking. Fenced play area for younger children with		Good conditon with signs of wear and fading.	Play equipment set within bark. Play equipment set with bark pit with raised wooden edge.			8 6	5 0 6 1	2		destination that reflects the importance of the space and caters for a greater range of
M/PS/FR/23/003	Grant Park	Forres	Moray Council	Destination	0-11	Play area set within central public park with toilets and parking. Fenced play area for younger children with  Small play area close to community facilties. Range	Medium	fading.  Good conditon with signs of wear and fading.  Good condition with	Play equipment set within bark. Play equipment set with bark pit with raised wooden edge. No surfaced paths to play			8 6	5 0 6 1	2	23 Good Play Value	destination that reflects the importance of the space and caters for a greater range of
	Grant Park					Play area set within central public park with toilets and parking. Fenced play area for younger children with	Medium	Good conditon with signs of wear and fading.	Play equipment set within bark. Play equipment set with bark pit with raised wooden edge.			8 6 8 6 7 6	5 0 6 1 5 0	2		destination that reflects the importance of the space and caters for a greater range of
M/PS/FR/23/003	Grant Park	Forres	Moray Council	Destination	0-11	Play area set within central public park with toilets and parking. Fenced play area for younger children with  Small play area close to community facilties. Range of wooden play equipment.	Medium	fading.  Good conditon with signs of wear and fading.  Good condition with	Play equipment set within bark. Play equipment set with bark pit with raised wooden edge. No surfaced paths to play area.			8 6 8 6 7 6	5 0 6 1 5 0	2	23 Good Play Value	destination that reflects the importance of the space and caters for a greater range of
M/PS/FR/23/003	Grant Park	Forres	Moray Council	Destination	0-11	Play area set within central public park with toilets and parking. Fenced play area for younger children with  Small play area close to community facilties. Range of wooden play equipment.  Play area set within green	Medium	fading.  Good conditon with signs of wear and fading.  Good condition with some signs of wear.	Play equipment set within bark. Play equipment set with bark pit with raised wooden edge. No surfaced paths to play area. Play equipment set within			8 6 8 6 7 6	5 0 6 1 5 0	2	23 Good Play Value	destination that reflects the importance of the space and caters for a greater range of
M/PS/FR/23/003	Grant Park	Forres	Moray Council	Destination	0-11	Play area set within central public park with toilets and parking. Fenced play area for younger children with  Small play area close to community facilties. Range of wooden play equipment.  Play area set within green square surrounded by	Medium Medium	Good conditon with signs of wear and fading.  Good condition with some signs of wear.	Play equipment set within bark. Play equipment set with bark pit with raised wooden edge. No surfaced paths to play area. Play equipment set within bark pits with raised timber	137 God		8 6 8 6 7 6	5 0 6 1 5 0	2	23 Good Play Value	destination that reflects the importance of the space and caters for a greater range of
M/PS/FR/23/003	Grant Park Falconer Avenue	Forres	Moray Council	Destination	0-11	Play area set within central public park with toilets and parking. Fenced play area for younger children with  Small play area close to community facilties. Range of wooden play equipment.  Play area set within green	Medium Medium	fading.  Good conditon with signs of wear and fading.  Good condition with some signs of wear.	Play equipment set within bark. Play equipment set with bark pit with raised wooden edge. No surfaced paths to play area. Play equipment set within	137 God	od .	8 6 8 6 7 6	5 0 6 1 5 0	2	23 Good Play Value	destination that reflects the importance of the space and caters for a greater range of

						Play area set beside playingfield. Located on													
						path network. Climbing			Set within flat grassed area.										
	Randolph Lane/Pilmuir					structure with slide in		Old and worn	Surfaced paths don't lead to										
M/PS/FR/23/006	Playing Field	Forres	Moray Council	LEAP	0-11	fenced area.	Medium	appearance.	equipment.	96	Poor	8	3	4	0	1	16	Poor Play Value	
																		·	
						Play area located close to a													
						number of neighbourhoods.													
						Recently updated and													
						provides a good range of equipment for different			Equipment set within grass mats and accessed from										Decembly installed play
M/PS/FR/23/007	Mannachie Park	Forres	Moray Council	NEAP	0-11	ages and abiliies.	Medium	Very good condition.	surface path over grass.	140	Good	٥		7	2	2	27	High Play Value	Recently installed play equipment
141/1-3/1-14/23/007	IVIAIIIIACIIIC FAIK	Torres	Ivioray Couricii	INLAF	0-11	Play area within wider area	Iviculuiii	Equipment has worn	Equipment set within bark	140	dood	0	0				2/	ligii riay value	ечиртен
						of grassed open space. Play		appearance and at	with raised timber edge round										
	West of Thornhill -					equipment for younger		time of site visit swing	_										
M/PS/FR/23/008	Twinning Link	Forres	Private	LEAP	0-11	children.	Medium	set broken.	grass to play area.			6	6	6	0	2	20 F	Reasonable Play Value	
						Play area adjacent to small													
						grass pitch. Fenced from													
						road and burn. Small range													
						of equipment primarily for younger children with		Reasonable condition	Grass mats around										
						climbing structure for older		with signs of age and	equipment. No paths across										
M/PS/FR/23/009	Fleurs Place	Forres	Moray Council	LEAP	0-11	children.	Medium	wear.	grass to play equipment.	129	Good	8	8	8	0	2	26	Good Play Value	
						Play area within grass												,	
						landscaped area between		Older equipment with	No paths to play equipment.										Consider role of play area in
						houses. Small range of		signs of wear and	Flat surfaced paths through										context of other play areas
M/PS/FR/23/010	Thornhill Housing Estate	Forres	Moray Council	LAP	0-11	equipment.	Low	fading.	wider green space.	89	Good	5	2	3	0	2	12	Poor Play Value	nearby.
						Dlay park located to roor of													
						Play park located to rear of housing and accessed via		Reasonable condition	Play equipment set within										
						narrow paths. Range of play		with signs of age, wear											
M/PS/FR/23/011	Balnageith Rise	Forres	Private	LEAP	0-11	equipment provided.	Medium	and fading.	area but not to equipment.			6	7	7	0	2	22	Good Play Value	
						Well overlooked small play													
						area set within grassed			Play equipment set within										
						square. Range of equipment			bark pit with raised timber										
M/DC/ED/22/012	Consistin Consess		Duitanta	LEAP	0.11	primarily for younger children.	NA a dissas	Good condition.	edge. Path leading to play			_					17	Danasan In Diago Value	
M/PS/FR/23/012	Cumiskie Crescent	Forres	Private	LEAP	0-11	children.	Medium	Good condition.	area is bark.			Ь	Ь	4	- 0		1/	Reasonable Play Value	
						Well overlooked play area													
						within grass landscaped			Grass mats around										
						square. Good range of			equipment. No paths across										
M/PS/FR/23/013	Lapwing View	Forres	Private	LEAP	0-11	timber equipment.	Medium	Good condition.	grass to play equipment.			6	7	7	0	1	21	Reasonable Play Value	
						Large grass playing fields													
						with limited range of play		Older equipment with											Consider role of play area in
M/DS/ED/22/01/	Povsvala Park	Forres	Moray Council	LEAP	0-11	equipment (swings) on	Medium	signs of wear and fading.	grass. Good path network	02	Good	_		2		2	16	Poor Play Value	context of other play areas and wider open space.
M/PS/FR/23/014	Noysvale Falk	Forres	Moray Council	LEAF	0-11	edge. Play equipment within	ivieululli	lauliig.	through wider open space.	82	GUUU	/	4	3	U	2	10	rooi riay value	and wider open space.
						school grounds including													
						agility style equipment and													
						bouldering style rock.													
	Anderson's Primary School					Access restricted during			Play equipment set within										
M/PS/FR/23/015	Forres	Forres	Moray Council	LEAP	5-11	school hours.	High	Reasonable condition	surfaced playground.		Fair	6	6	4	0	1	17 I	Reasonable Play Value	
						Villago recreational grave													
						Village recreational ground with play area, grass playing													
						field and picnic benches. Car													
						parking adjacent with toilets			Play equipment set within										
						open seasonally. Good			bark with raised timber edge.										
						range of play equipment.		Good conditon with	Whilst play area is enclosed by										
	Recreation Ground					Covered pavilions with		signs of wear and	wall nearby entrance is onto a										
M/PS/GM/23/001	Garmouth	Garmouth	Other	LEAP	0-11	seating.	Medium	fading.	road with no pavement.	135	Good	8	8	8	0	2	26	Good Play Value	

					1 '	play area within e overlooked by											
					1 ' '	ng. Brightly coloured											
						range of equipment.			Grass mats around								
					Square	e is unfenced and			equipment. No paths across								
M/PS/HP/23/001	Farquhar Street	Hopeman	Moray Council	LEAP	5-11 open t	to residential road.	Medium	Good bright conditon.	grass to play equipment.		Good	6	6	7 0	2	21 Reasonable Play Value	
					Village	e playing fields with											
					1 -	ark, playing field and											
					1 1 1 1 1 1 1 1 1 1 1 1 1 1 1 1 1 1 1 1	ramps. Good range of											
						ment for variety of											
						oups including			Located within grassed area								
					1	ional play equipment rooden agility style		Signs of age/wear and deteriorating	with climbing structure in bark pit. Improve accessibilty								
M/PS/HP/23/002	Hopeman Playing Field	Hopeman	Moray Council	LEAP	5-15 equipr		Medium	condition.	mobility impaired.	144	Poor	8	7	8 2	2	27 High Play Value	
,,	in openium maying meta	- Inopenium	inioral council		S 25   equip.		curu	- Communication	income, impared					1		27 Tingir Tay Value	
						playspace located											
					1	landscaped area of											
					1	ntial development. ment largely agility		Good condition with	Located within grassed area with dropped kerb but no								
M/PS/HP/23/003	Meadow View	Hopeman	Private	LEAP			Medium	some signs of wear.	surfaced paths.			6	6	6 0	1	19 Reasonable Play Value	
, ,,,,,,,,,,,,,,,,,,,,,,,,,,,,,,,,,,,,,		.,			5,,,,,,,	, ,		3	Play equipment located in								
					1 '	area within wider		Reasonable conditon	bark pits. No surfaced paths								
/DC /v= /DC /DC 4					1 -	ed open space. Good	l	with signs of wear and	across grass to play	400			_			47.0	
M/PS/KE/23/001	Den Playing Field Keith	Keith	Moray Council	LEAP	0-11 range	of equipment.	Low	fading.	equipment.	120	Good	6	5	5 0	1	17 Reasonable Play Value	
					Public	park with attractive											
					1	caped setting with play											
						pitch and skate ramp .											
						range of play			Play equipment located within								
M/PS/KE/23/003	Cuthil Park Keith	Keith	Moray Council	LEAP	0-17   equipr	ment for a variety of	High	Good condition.	grass. Lit surfaced paths through play park.	130	Good	8	a	g 1	2	29 High Play Value	
WI/1 3/ KL/ 23/ 003	Cutili Fark Keltii	Keitii	Ivioray council	LLAI	U I Ugc giv	oups.	111611	Good Condition.	till ought play park.	155	Good			J 1		25 Hight ray value	
					Playpa	ark to rear of housing		Reasonable conditon									Consider role of play area in
						mall range of		with signs of wear and									context of other play areas
M/PS/KE/23/004	Braeside Housing Keith	Keith	Moray Council	LAP	0-11 equipr	ment.	Medium	fading.	with stepped access.	109	Good	6	5	5 0	2	18 Reasonable Play Value	and wider open space.
					Centra	ally located public											
						vith attractive			Play park located on flat part								
						caped setting with play			of public park. Most								
						outdoor gym and		Reasonable conditon	equipment located within								
						courts. Wide range of quipment for a variety		with some equipment showing signs of	grass area with paths around perimeter but not to play								
M/PS/KE/23/005	St Rufus Park Keith	Keith	Moray Council	Destination	1	groups.	High	fading/wear.	equipment.	143	Fair	8	8	8 0	2	26 Good Play Value	
, , , , , , , , , , , , , , , , , , , ,								G/	Play equipment located in							, , , , , , ,	
						play area adjacent to			bark pits with raised timber								
M/DC/VE/22/006	Eifo Dark Koith	Voith	Moray Counsil	LEAD	1	all pitches. To rear of	Modium	Good condition with	edge. Play area accessed	420	Good	_	6		3	22 Good Plan Value	
M/PS/KE/23/006	riie raik keitii	Keith	Moray Council	LEAP	0-11 housin	ng estate.	Medium	some new equipment.	through grass. Play equipment located in	128	Good	/	ь	0 0	2	23 Good Play Value	
									bark pits. No surfaced paths								
					I .	play park with limited		Good conditon with	across grass to play								
M/PS/KE/23/008	Colvin Court	Keith	Private	LEAP	0-11 range	of equipment.	Medium	signs of wear and age.	equipment.			5	3	6 0	1	15 Poor Play Value	
					Dlayers	ark to rear of housing											
						good range of bright		Reasonable conditon									
						ment. Narrow paths to		with signs of wear and	Play equipment located within								
M/PS/KE/23/009	Nelson Court	Keith	Other	LEAP	0-11 play ar		Medium	fading.	tarred area.			6	6	7 0	2	21 Reasonable Play Value	
						ark to rear of housing		Cood or a ditare title	Play equipment located in								
M/PS/KF/23/011	Nelson Terrace Keith	Keith	Moray Council	LEAP	0-11 with g	good range of ment.	Medium	Good conditon with some new equipment.	bark pits. Surfaced paths to play area.	12/	Good	5	6	7 0	2	20 Reasonable Play Value	
11/13/12/23/011	THE SOUL PETROCE RETURN	, citi	oru y courier	EL7 (I	Счар	c.it	cuidiii	some new equipment.	p.u, urcu.	124	3000	3				25 neasonable Flay value	
								At time of inspection									
								equipment was worn and faded with some	Play equipment located in bark pits accessed from grass								
									field. Playingfield accessed off								
					Play na	ark adjacent to		for this broken.									
						ark adjacent to gfield with good range		of this broken. However, replacement	narrow countryroad with								
					playing of equ	gfield with good range uipment given		However, replacement work appeared to be									
M/PS/KK/23/001	Knock Playing Field	Knock	Other	LEAP	playing of equ 0-11 locatio	gfield with good range uipment given on.		However, replacement	narrow countryroad with	134	Fair	4	7	6 0	2	19 Reasonable Play Value	
M/PS/KK/23/001			Other	LEAP	playing of equ 0-11 locatio Playpa	gfield with good range sipment given on. ark close to housing		However, replacement work appeared to be	narrow countryroad with small grass verge (no	134	Fair	4	7	6 0	2	19 Reasonable Play Value	
M/PS/KK/23/001  M/PS/KN/23/001	Southside Main Playground		Other	LEAP	playing of equ 0-11 locatio Playpa	gfield with good range uipment given on. ark close to housing good range of		However, replacement work appeared to be	narrow countryroad with small grass verge (no	134	Fair	4	7	6 0	2	19 Reasonable Play Value 25 Good Play Value	

						Fenced playpark in Square											
						surrounded by housing											
						providing a good range of equipment. Managed by											
M/PS/KN/23/002	Tonchard Crossont	Kinloss	Other	LEAP	0-11	MOD.	Medium	Condition excellent.	Good accessibilty.			ے	اء	ا ا	2	23 Good Play Value	
IVI/P3/KIN/23/UU2	Tencharu Crescent	KIIIIOSS	Other	LEAP	0-11	Playpark with grass open	ivieulum	Condition excellent.	Good accessibility .			0	0	/ 2		23 Good Play Value	
						space to rear of housing											
						with some overlooking.											
						Bright colours with good											
						variety of play											
M/PS/KN/23/003	Burnside	Kinloss	Other	LEAP	0-11	opportunities.	Medium	Condition excellent.	Good accessibilty.			6	7	8 2	2	25 Good Play Value	
						1			·							,	
						Attractive play space close											
						to housing. Primarily for											
M/PS/KN/23/004	North Road Play Area	Kinloss	Other	LEAP	0-11	younger children.	Medium	Good condition.	Good accessiblity.			6	6	5 2	2	21 Reasonable Play Value	
						Play opportunities within											
						school playground provide a											
						a good variety of play											
						opportunities. Access											
NA /DC /VNI /22 /005	Window Daimon, Cabaal	Windows	Marroy Carracil	LEAD	0.17	restricted during school	l II ala	C d diki	Good accessiblity. Access		C4	_	-		ا	24 High Plan Value	
M/PS/KN/23/005	Kinloss Primary School	Kinloss	Moray Council	LEAP	0-17	hours.	High	Good condition.	restricted during school hours.		Good	/	/	9 6	- 2	31 High Play Value	
						Fenced play area within											
						distillery grounds and											
						located behind buildings.											
						Limited range of equipment											
						with an old fashioned		Reasonable condtion	Narrow path through grass to								
M/PS/KO/23/001	Tamdhu Distllery	Knockando Low	Other	LAP	0-11	appearance.	Low	given age.	play equipment.	77	Poor	3	3	4 0	1	11 Poor Play Value	
						Play area adjacent to											
						playing field beside beach											
						with benches and parking	1	signs of wear and	surfaced path. Play equipment								
						nearby. Good range of		_	set within grass with no paths								
M/PS/KS/23/001	Kingston Playingfield	Kingston	Moray Council	LEAP	5-11	colourful equipment.	Low	condtion overall.	directly to this.	101	Fair	6	8	7 0	1	22 Good Play Value	
						Diaa.aaithia aabaal											
						Play area within school grounds with a wide variety		Varying condtion of									
						of play opportunties	1	play equipment									
						including an outdoor gym.		ranging from good to	Accessed through grass.								
						Access restricted during		equipment fenced off	School grounds remote from								
M/PS/KU/23/001	Knockando Primary School	Knockando Upr	Moray Council	LEAP	0-17	school hours.	1	not for use.	housing.		Fair	6	8	4 2	2	22 Good Play Value	
, , , , , , , ,	,,,,,,,,,,,,,,,,,,,,,,,,,,,,,,,,,,,,,,,															, , , , , , , , , , , , , , , , , , , ,	
						Small play area suitable for											
						younger children only. Set		Older equipment with	Play equipment set within								
	Woodlands Drive/Drumbeg					to rear of housing within a		signs of wear and	bark. Surfaced path to play								
M/PS/LB/23/001	Crescent	Lhanbryde	Private	LEAP	0-4	green space.	Low	fading.	area.			7	6	5 0	1	19 Reasonable Play Value	
						Grassed area close to school											
						with good range of brightly			Play equipment set within								
MA/DC/LD/22/002	Diamin of in la	I banka da	Marray Carry 1	LEAD	0.11	coloured play equipment	Na adia	Some equipment	grass. Surfaced path along	400	Cd					ac Cood Planks	
M/PS/LB/23/002	Piayingtieid	Lhanbryde	Moray Council	LEAP	0-11	and benches nearby.	Medium	appears new.	edge of play area. Set within flat grassed area.	138	Good	8	8	/ 1	2	26 Good Play Value	
						Small play park within school grounds. Access			School location means play								
						restricted during school		Older equipment in	equipment is remote from								
M/PS/LG/23/001	Logie Primary School	Logie	Moray Council	LEAP	0-11	hours.		reasonable condition.	housing.		Good	7	8	3 0	2	20 Reasonable Play Value	
, . 5, 25, 25, 601	2-0.0 - 1 , 5011001	-38.0			1	Small well equipped play	ca.am	- 2350 Table Contaction.								20 neadonable i lay value	
						park with brightly coloured											
						surfaces with											
						transport/road theme.			Located on quiet street. Good								
						Primarliy for younger			level wet pour surfaces to								
M/PS/LM/23/001	Coulardbank Crescent	Lossiemouth	Other	LEAP	0-11	children	Medium	Excellent condition.	access play equipment.			6	7	7 1	2	23 Good Play Value	
						Play space with two distinct											
						areas set within grassed			Located on quiet street. Good								
NA /DC // NA / 22 / 25 -	F		OUL	1545	0.44	area with a good range of	N 4 - 4"	E	level wet pour surfaces to							24 6	
M/PS/LM/23/003	rreeman Way	Lossiemouth	otner	LEAP	0-11	play equipment.	Medium	Excellent condition.	access play equipment.			6	8	/ 1	2	24 Good Play Value	

									Dlay aguinment lessted within									
									Play equipment located within bark pits with raised timber									
						Playpark beside playingfield			edge. Sloping sufaced access									
						and close to Lossiemouth			path does not extend to play									
						High School. Good range of			equipment. Access for most									
						equipment for variety of			visitors is likely to require									
M/PS/LM/23/004	High School	Lossiemouth	Moray Council	NEAP	0-15	ages.	High	Good condition.	crossing Coulardbank Road.	14	5 Good	7	7	8	0	2 24 G	ood Play Value	
								Older equipment with										
								signs of wear and fading but in										
						Small fenced play area for		reasonable condition.	Unsurfaced informal path.									
						younger children. Limited		Benches signa of	Play equipment located in									
M/PS/LM/23/005	Lossiemouth High School	Lossiemouth	Moray Council	LAP	0-4	range of equipment.	Medium	degradation.	bark pit.		Good	8	4	4	1	1 18 Re	easonable Play Value	
						Play park set within												
						landscaped area of old railway station/esplanade.												
						Variety of brightly coloured		Signs of wear and	Surfaced paths to edge of play									
						play equipment. Noted		fading but in	park. Play equipment set									
M/PS/LM/23/006	Old Station Park	Lossiemouth	Moray Council	LEAP	0-11	informal skate ramps.	Medium	reasonable condition.	within bark surfaces.	133	2 Good	8	5	3	0	2 18 Re	easonable Play Value	
						Play park located within												
						grassed areas close to		1 1	Playpark surfacing is bark with									
	Commerce Street/Brander					foreshore. Variety of equipment for range of		signs of wear and fading but in	raised timber permiter with no paths into play area. Slope									
M/PS/LM/23/007		Lossiemouth	Moray Council	LEAP	0-15	ages.	Medium		to edge of Commerce Street.	12	7 Fair	5	6	5	0	2 18 8	easonable Play Value	
,		2000.0	moray council		10 20	45631	ca.a		to eage or commerce on eeu		1		Ť				casonasie i lay value	
									Play equipment located within									
									grass. Surfaced paths to play									
						Well overlooked play area			area but not to equipment.									
	David					within centre of			Path network allows access for									
	Boyd Anderson/Coulardbank	Lossiamouth	Moray Council	LEAP	0-11	neighbourhood with range of equipment.	Medium	Reasonable conditon.	a large number of houses without crossing roads.	110	9 Fair	۵	5	5	0	1 19 8	easonable Play Value	
111/1 3/ 211// 23/ 003	/ Inderson/ codiarabank	Lossiciiiodtii	Wordy Council	EE/ II		or equipment.	Wicaiaiii	neusonable condition.	Without crossing rodus.		J I un	Ĭ		3		1 15 11	casonable i lay value	
						Small play area wih limited												
						range of play equipment.			Play equipment located within									Consider role of play area in
NA/DC/I NA/22/040	Shaaldataa Blass	l assissanth	Maray Cayrail	145	F 11	range of play equipment. Overlooking limited due to		1 1	matting that is slightly raised	0	4 5	_	1	2		1 10 00		context of other play areas
M/PS/LM/23/010	Shackleton Place	Lossiemouth	Moray Council	LAP	5-11	range of play equipment. Overlooking limited due to	Low	1 1	' ' '	9.	4 Good	5	1	3	0	1 10 Pc		
M/PS/LM/23/010	Shackleton Place	Lossiemouth	Moray Council	LAP	5-11	range of play equipment. Overlooking limited due to	Low	1 1	matting that is slightly raised	9,	4 Good	5	1	3	0	1 10 Pc		context of other play areas
M/PS/LM/23/010	Shackleton Place	Lossiemouth	Moray Council	LAP	5-11	range of play equipment. Overlooking limited due to orientation of housing.  Play area close to Hythehill School with range of	Low	1 1	matting that is slightly raised	9.	4 Good	5	1	3	0	1 10 Pc		context of other play areas
M/PS/LM/23/010	Shackleton Place	Lossiemouth	Moray Council	LAP	5-11	range of play equipment. Overlooking limited due to orientation of housing.  Play area close to Hythehill School with range of equipment primarily for	Low	1 1	matting that is slightly raised from surrounding paving.	9.	4 Good	5	1	3	0	1 10 Pc		context of other play areas
M/PS/LM/23/010	Shackleton Place	Lossiemouth	Moray Council	LAP	5-11	range of play equipment. Overlooking limited due to orientation of housing.  Play area close to Hythehill School with range of equipment primarily for younger children. Well		1 1	matting that is slightly raised from surrounding paving.  Play park is sloped. Play equipment set within wet pour. Surfaced path runs	94	4 Good	5	1	3	0	1 10 Pc		context of other play areas
						range of play equipment. Overlooking limited due to orientation of housing.  Play area close to Hythehill School with range of equipment primarily for younger children. Well overlooked by neighbouring		signs of age and wear.	matting that is slightly raised from surrounding paving.  Play park is sloped. Play equipment set within wet pour. Surfaced path runs adjacent to play area but does	9.	4 Good	5	1	3	0		oor Play Value	context of other play areas
	Shackleton Place  Hythehill Playspace		Moray Council Other	LAP	5-11	range of play equipment. Overlooking limited due to orientation of housing.  Play area close to Hythehill School with range of equipment primarily for younger children. Well overlooked by neighbouring housing.		1 1	matting that is slightly raised from surrounding paving.  Play park is sloped. Play equipment set within wet pour. Surfaced path runs	9.	4 Good	5	7	3 5	0			context of other play areas
						range of play equipment. Overlooking limited due to orientation of housing.  Play area close to Hythehill School with range of equipment primarily for younger children. Well overlooked by neighbouring housing.  Small fenced play area		signs of age and wear.	matting that is slightly raised from surrounding paving.  Play park is sloped. Play equipment set within wet pour. Surfaced path runs adjacent to play area but does	9.	4 Good	7	7	5	0		oor Play Value	context of other play areas
						range of play equipment. Overlooking limited due to orientation of housing.  Play area close to Hythehill School with range of equipment primarily for younger children. Well overlooked by neighbouring housing.  Small fenced play area located between housing.	High	signs of age and wear.	matting that is slightly raised from surrounding paving.  Play park is sloped. Play equipment set within wet pour. Surfaced path runs adjacent to play area but does not lead to play equipment.	9.	4 Good	7	7	3	0		oor Play Value	context of other play areas
						range of play equipment. Overlooking limited due to orientation of housing.  Play area close to Hythehill School with range of equipment primarily for younger children. Well overlooked by neighbouring housing.  Small fenced play area	High	signs of age and wear.	matting that is slightly raised from surrounding paving.  Play park is sloped. Play equipment set within wet pour. Surfaced path runs adjacent to play area but does	9.	4 Good	7	7	3	0		oor Play Value	context of other play areas
M/PS/LM/23/011		Lossiemouth	Other			range of play equipment. Overlooking limited due to orientation of housing.  Play area close to Hythehill School with range of equipment primarily for younger children. Well overlooked by neighbouring housing.  Small fenced play area located between housing. Limited range of equipment	High	signs of age and wear.  Good condition.	matting that is slightly raised from surrounding paving.  Play park is sloped. Play equipment set within wet pour. Surfaced path runs adjacent to play area but does not lead to play equipment.  Reasonable access. Wet pour	9.	4 Good	7	7	5	0	1 20 Re	oor Play Value	context of other play areas
M/PS/LM/23/011	Hythehill Playspace	Lossiemouth	Other	LEAP	5-11	range of play equipment. Overlooking limited due to orientation of housing.  Play area close to Hythehill School with range of equipment primarily for younger children. Well overlooked by neighbouring housing.  Small fenced play area located between housing. Limited range of equipment primarily for younger children.	High	signs of age and wear.  Good condition.  Reasonable condtion	matting that is slightly raised from surrounding paving.  Play park is sloped. Play equipment set within wet pour. Surfaced path runs adjacent to play area but does not lead to play equipment.  Reasonable access. Wet pour and surfaced paths to play	9.	4 Good	7	7	5	0	1 20 Re	oor Play Value easonable Play Value	context of other play areas
M/PS/LM/23/011 M/PS/LM/23/012	Hythehill Playspace  South Of Covesea Terrace	Lossiemouth	Other	LEAP	5-11	range of play equipment. Overlooking limited due to orientation of housing.  Play area close to Hythehill School with range of equipment primarily for younger children. Well overlooked by neighbouring housing.  Small fenced play area located between housing. Limited range of equipment primarily for younger children.	High	signs of age and wear.  Good condition.  Reasonable condtion	matting that is slightly raised from surrounding paving.  Play park is sloped. Play equipment set within wet pour. Surfaced path runs adjacent to play area but does not lead to play equipment.  Reasonable access. Wet pour and surfaced paths to play equipment.	94	4 Good	7	7	5	0	1 20 Re	oor Play Value easonable Play Value	context of other play areas
M/PS/LM/23/011 M/PS/LM/23/012	Hythehill Playspace  South Of Covesea Terrace  St Gerardines Primary	Lossiemouth	Other	LEAP	5-11	range of play equipment. Overlooking limited due to orientation of housing.  Play area close to Hythehill School with range of equipment primarily for younger children. Well overlooked by neighbouring housing.  Small fenced play area located between housing. Limited range of equipment primarily for younger children.	High	signs of age and wear.  Good condition.  Reasonable condtion	matting that is slightly raised from surrounding paving.  Play park is sloped. Play equipment set within wet pour. Surfaced path runs adjacent to play area but does not lead to play equipment.  Reasonable access. Wet pour and surfaced paths to play	9.	4 Good	7	7 5 5	5 5 5 5 5 5 5 5 5 6 6 6 6 6 6 6 6 6 6 6	0	1 20 Re	oor Play Value easonable Play Value	context of other play areas
M/PS/LM/23/011  M/PS/LM/23/012	Hythehill Playspace  South Of Covesea Terrace  St Gerardines Primary	Lossiemouth	Other	LEAP	5-11 0-11	range of play equipment. Overlooking limited due to orientation of housing.  Play area close to Hythehill School with range of equipment primarily for younger children. Well overlooked by neighbouring housing.  Small fenced play area located between housing. Limited range of equipment primarily for younger children.  Play area within school grounds. Access restricted	High Medium	Good condition.  Reasonable condtion given age.	matting that is slightly raised from surrounding paving.  Play park is sloped. Play equipment set within wet pour. Surfaced path runs adjacent to play area but does not lead to play equipment.  Reasonable access. Wet pour and surfaced paths to play equipment.  Access good. Restricted access	94		7	7 5	5 5 5	0	1 20 Re	easonable Play Value	context of other play areas
M/PS/LM/23/011  M/PS/LM/23/012	Hythehill Playspace  South Of Covesea Terrace  St Gerardines Primary	Lossiemouth	Other	LEAP	5-11 0-11	range of play equipment. Overlooking limited due to orientation of housing.  Play area close to Hythehill School with range of equipment primarily for younger children. Well overlooked by neighbouring housing.  Small fenced play area located between housing. Limited range of equipment primarily for younger children.  Play area within school grounds. Access restricted during school hours.	High Medium	Good condition.  Reasonable condtion given age.	matting that is slightly raised from surrounding paving.  Play park is sloped. Play equipment set within wet pour. Surfaced path runs adjacent to play area but does not lead to play equipment.  Reasonable access. Wet pour and surfaced paths to play equipment.  Access good. Restricted access during school hours.			7	7 5 8	3 3 5 5	0	1 20 Re	easonable Play Value	context of other play areas
M/PS/LM/23/011  M/PS/LM/23/012  M/PS/LM/23/015	Hythehill Playspace  South Of Covesea Terrace  St Gerardines Primary School	Lossiemouth  Lossiemouth  Lossiemouth	Other Other Moray Council	LEAP  LAP  LEAP	5-11 0-11 5-11	range of play equipment. Overlooking limited due to orientation of housing.  Play area close to Hythehill School with range of equipment primarily for younger children. Well overlooked by neighbouring housing.  Small fenced play area located between housing. Limited range of equipment primarily for younger children.  Play area within school grounds. Access restricted during school hours.  Play area within school grounds. Access restricted	High Medium High	Good condition.  Reasonable condtion given age.  Reasonable conditon.	matting that is slightly raised from surrounding paving.  Play park is sloped. Play equipment set within wet pour. Surfaced path runs adjacent to play area but does not lead to play equipment.  Reasonable access. Wet pour and surfaced paths to play equipment.  Access good. Restricted access during school hours.		Fair	7 4 7	7 5 8	3 3 5 5	0	1 20 Re 2 14 Pe	easonable Play Value  oor Play Value  oor Play Value	context of other play areas
M/PS/LM/23/011  M/PS/LM/23/012  M/PS/LM/23/015	Hythehill Playspace  South Of Covesea Terrace  St Gerardines Primary School	Lossiemouth  Lossiemouth  Lossiemouth	Other	LEAP	5-11 0-11	range of play equipment. Overlooking limited due to orientation of housing.  Play area close to Hythehill School with range of equipment primarily for younger children. Well overlooked by neighbouring housing.  Small fenced play area located between housing. Limited range of equipment primarily for younger children.  Play area within school grounds. Access restricted during school hours.	High Medium	Good condition.  Reasonable condtion given age.  Reasonable conditon.	matting that is slightly raised from surrounding paving.  Play park is sloped. Play equipment set within wet pour. Surfaced path runs adjacent to play area but does not lead to play equipment.  Reasonable access. Wet pour and surfaced paths to play equipment.  Access good. Restricted access during school hours.			7 4 7	1	3 3 5 5	0 0 0	1 20 Re 2 14 Pe	easonable Play Value	context of other play areas
M/PS/LM/23/011  M/PS/LM/23/012  M/PS/LM/23/015	Hythehill Playspace  South Of Covesea Terrace  St Gerardines Primary School	Lossiemouth  Lossiemouth  Lossiemouth	Other Other Moray Council	LEAP  LAP  LEAP	5-11 0-11 5-11	range of play equipment. Overlooking limited due to orientation of housing.  Play area close to Hythehill School with range of equipment primarily for younger children. Well overlooked by neighbouring housing.  Small fenced play area located between housing. Limited range of equipment primarily for younger children.  Play area within school grounds. Access restricted during school hours.  Play area within school grounds. Access restricted	High Medium High	Good condition.  Reasonable condtion given age.  Reasonable conditon.	matting that is slightly raised from surrounding paving.  Play park is sloped. Play equipment set within wet pour. Surfaced path runs adjacent to play area but does not lead to play equipment.  Reasonable access. Wet pour and surfaced paths to play equipment.  Access good. Restricted access during school hours.		Fair	7 4 4 6	1	3 3 5 5	0 0 0	1 20 Re 2 14 Pe	easonable Play Value  oor Play Value  oor Play Value	context of other play areas
M/PS/LM/23/011  M/PS/LM/23/012  M/PS/LM/23/015	Hythehill Playspace  South Of Covesea Terrace  St Gerardines Primary School	Lossiemouth  Lossiemouth  Lossiemouth	Other Other Moray Council	LEAP  LAP  LEAP	5-11 0-11 5-11	range of play equipment. Overlooking limited due to orientation of housing.  Play area close to Hythehill School with range of equipment primarily for younger children. Well overlooked by neighbouring housing.  Small fenced play area located between housing. Limited range of equipment primarily for younger children.  Play area within school grounds. Access restricted during school hours.  Play area within school grounds. Access restricted during school hours.	High Medium High	Good condition.  Reasonable condtion given age.  Reasonable conditon.	matting that is slightly raised from surrounding paving.  Play park is sloped. Play equipment set within wet pour. Surfaced path runs adjacent to play area but does not lead to play equipment.  Reasonable access. Wet pour and surfaced paths to play equipment.  Access good. Restricted access during school hours.		Fair	7 4 4 7	1	3 5 3	0 0 0	1 20 Re 2 14 Pe	easonable Play Value  oor Play Value  oor Play Value	context of other play areas
M/PS/LM/23/011  M/PS/LM/23/012  M/PS/LM/23/015  M/PS/LM/23/016	Hythehill Playspace  South Of Covesea Terrace  St Gerardines Primary School  Hythehill Primary School	Lossiemouth  Lossiemouth  Lossiemouth	Other  Other  Moray Council	LEAP  LEAP  LEAP	5-11 5-11 5-11	range of play equipment. Overlooking limited due to orientation of housing.  Play area close to Hythehill School with range of equipment primarily for younger children. Well overlooked by neighbouring housing.  Small fenced play area located between housing. Limited range of equipment primarily for younger children.  Play area within school grounds. Access restricted during school hours.  Play area within school grounds. Access restricted during school hours.  Village play area to the rear of housing set within grassed area. Provides a	High Medium High	Good condition.  Reasonable condition given age.  Reasonable condition.  Reasonable condition.	matting that is slightly raised from surrounding paving.  Play park is sloped. Play equipment set within wet pour. Surfaced path runs adjacent to play area but does not lead to play equipment.  Reasonable access. Wet pour and surfaced paths to play equipment.  Access good. Restricted access during school hours.  Access good. Restricted access during school hours.		Fair	7 4 4 7	1	3 3 3	0 0 0	1 20 Re 2 14 Pc 2 22 G	easonable Play Value  oor Play Value  ood Play Value  easonable Play Value	context of other play areas
M/PS/LM/23/011  M/PS/LM/23/012  M/PS/LM/23/015	Hythehill Playspace  South Of Covesea Terrace  St Gerardines Primary School  Hythehill Primary School	Lossiemouth  Lossiemouth  Lossiemouth	Other Other Moray Council	LEAP  LAP  LEAP	5-11 0-11 5-11	range of play equipment. Overlooking limited due to orientation of housing.  Play area close to Hythehill School with range of equipment primarily for younger children. Well overlooked by neighbouring housing.  Small fenced play area located between housing. Limited range of equipment primarily for younger children.  Play area within school grounds. Access restricted during school hours.  Play area within school grounds. Access restricted during school hours.  Village play area to the rear of housing set within grassed area. Provides a	High Medium High	Good condition.  Reasonable condition given age.  Reasonable condition.	matting that is slightly raised from surrounding paving.  Play park is sloped. Play equipment set within wet pour. Surfaced path runs adjacent to play area but does not lead to play equipment.  Reasonable access. Wet pour and surfaced paths to play equipment.  Access good. Restricted access during school hours.  Access good. Restricted access during school hours.		Fair	7 7 6	1 	3 3 3	0 0 0 0 0 0	1 20 Re 2 14 Pc 2 22 G	easonable Play Value  oor Play Value  oor Play Value	context of other play areas
M/PS/LM/23/011  M/PS/LM/23/012  M/PS/LM/23/015  M/PS/LM/23/016	Hythehill Playspace  South Of Covesea Terrace  St Gerardines Primary School  Hythehill Primary School	Lossiemouth  Lossiemouth  Lossiemouth	Other  Other  Moray Council	LEAP  LEAP  LEAP	5-11 5-11 5-11	range of play equipment. Overlooking limited due to orientation of housing.  Play area close to Hythehill School with range of equipment primarily for younger children. Well overlooked by neighbouring housing.  Small fenced play area located between housing. Limited range of equipment primarily for younger children.  Play area within school grounds. Access restricted during school hours.  Play area within school grounds. Access restricted during school hours.  Village play area to the rear of housing set within grassed area. Provides a good range of equipment.	High  High  High	Good condition.  Reasonable condition given age.  Reasonable condition.  Reasonable condition.	matting that is slightly raised from surrounding paving.  Play park is sloped. Play equipment set within wet pour. Surfaced path runs adjacent to play area but does not lead to play equipment.  Reasonable access. Wet pour and surfaced paths to play equipment.  Access good. Restricted access during school hours.  Access good. Restricted access during school hours.		Fair	7 6 6		3 3 3	0 0 0 0 0	1 20 Re 2 14 Pc 2 22 G	easonable Play Value  oor Play Value  ood Play Value  easonable Play Value	context of other play areas
M/PS/LM/23/011  M/PS/LM/23/012  M/PS/LM/23/015  M/PS/LM/23/016	Hythehill Playspace  South Of Covesea Terrace  St Gerardines Primary School  Hythehill Primary School	Lossiemouth  Lossiemouth  Lossiemouth	Other  Other  Moray Council	LEAP  LEAP  LEAP	5-11 5-11 5-11	range of play equipment. Overlooking limited due to orientation of housing.  Play area close to Hythehill School with range of equipment primarily for younger children. Well overlooked by neighbouring housing.  Small fenced play area located between housing. Limited range of equipment primarily for younger children.  Play area within school grounds. Access restricted during school hours.  Play area within school grounds. Access restricted during school hours.  Village play area to the rear of housing set within grassed area. Provides a good range of equipment.	High  High  High	Good condition.  Reasonable condition given age.  Reasonable condition.  Reasonable condition.	matting that is slightly raised from surrounding paving.  Play park is sloped. Play equipment set within wet pour. Surfaced path runs adjacent to play area but does not lead to play equipment.  Reasonable access. Wet pour and surfaced paths to play equipment.  Access good. Restricted access during school hours.  Access good. Restricted access during school hours.		Fair	7 6 6		3 5 3 3	0 0 0 0 0	1 20 Re 2 14 Pc 2 22 G	easonable Play Value  oor Play Value  ood Play Value  easonable Play Value	context of other play areas
M/PS/LM/23/011  M/PS/LM/23/012  M/PS/LM/23/015  M/PS/LM/23/016	Hythehill Playspace  South Of Covesea Terrace  St Gerardines Primary School  Hythehill Primary School	Lossiemouth  Lossiemouth  Lossiemouth	Other  Other  Moray Council	LEAP  LEAP  LEAP	5-11 5-11 5-11	range of play equipment. Overlooking limited due to orientation of housing.  Play area close to Hythehill School with range of equipment primarily for younger children. Well overlooked by neighbouring housing.  Small fenced play area located between housing. Limited range of equipment primarily for younger children.  Play area within school grounds. Access restricted during school hours.  Play area within school grounds. Access restricted during school hours.  Village play area to the rear of housing set within grassed area. Provides a good range of equipment.  Play area at village hall with range of equipment	High  High  High	Good condition.  Reasonable condition given age.  Reasonable condition.  Reasonable condition.	matting that is slightly raised from surrounding paving.  Play park is sloped. Play equipment set within wet pour. Surfaced path runs adjacent to play area but does not lead to play equipment.  Reasonable access. Wet pour and surfaced paths to play equipment.  Access good. Restricted access during school hours.  Access good. Restricted access during school hours.		Fair	7 4 7 6 6		3 5 3 3	0 0 0 0 0	1 20 Re 2 14 Pc 2 22 G	easonable Play Value  oor Play Value  ood Play Value  easonable Play Value	context of other play areas
M/PS/LM/23/011  M/PS/LM/23/012  M/PS/LM/23/015  M/PS/LM/23/016	Hythehill Playspace  South Of Covesea Terrace  St Gerardines Primary School  Hythehill Primary School  Lintmill Housing	Lossiemouth  Lossiemouth  Lossiemouth	Other  Other  Moray Council  Moray Council	LEAP  LEAP  LEAP	5-11 5-11 5-11	range of play equipment. Overlooking limited due to orientation of housing.  Play area close to Hythehill School with range of equipment primarily for younger children. Well overlooked by neighbouring housing.  Small fenced play area located between housing. Limited range of equipment primarily for younger children.  Play area within school grounds. Access restricted during school hours.  Play area within school grounds. Access restricted during school hours.  Village play area to the rear of housing set within grassed area. Provides a good range of equipment.  Play area at village hall with range of equipment primarily aimed at younger children.	High  High  High	Good condition.  Reasonable condition given age.  Reasonable condition.  Reasonable condition.	matting that is slightly raised from surrounding paving.  Play park is sloped. Play equipment set within wet pour. Surfaced path runs adjacent to play area but does not lead to play equipment.  Reasonable access. Wet pour and surfaced paths to play equipment.  Access good. Restricted access during school hours.  Access good. Restricted access during school hours.  Flat grass area. No paths to play area.  Play equipment set within bark pits with raised timber		Fair Good 4 Good	7 4 7 6		3 3 3 5	0 0 0 0 0 0 0 2	1 20 Re 2 14 Pc 2 22 Gr 2 17 Re 1 19 Re	easonable Play Value  oor Play Value  ood Play Value  easonable Play Value	context of other play areas
M/PS/LM/23/011  M/PS/LM/23/012  M/PS/LM/23/016  M/PS/LM/23/001	Hythehill Playspace  South Of Covesea Terrace  St Gerardines Primary School  Hythehill Primary School  Lintmill Housing	Lossiemouth  Lossiemouth  Lossiemouth  Lossiemouth	Other  Other  Moray Council  Moray Council	LEAP  LEAP  LEAP	5-11 0-11 5-11 5-11	range of play equipment. Overlooking limited due to orientation of housing.  Play area close to Hythehill School with range of equipment primarily for younger children. Well overlooked by neighbouring housing.  Small fenced play area located between housing. Limited range of equipment primarily for younger children.  Play area within school grounds. Access restricted during school hours.  Village play area to the rear of housing set within grassed area. Provides a good range of equipment.  Play area at village hall with range of equipment primarily aimed at younger children.  Play area within school	High High High	Good condition.  Reasonable condition given age.  Reasonable condition.  Reasonable condition.  Good condition with some signs of ageing.	matting that is slightly raised from surrounding paving.  Play park is sloped. Play equipment set within wet pour. Surfaced path runs adjacent to play area but does not lead to play equipment.  Reasonable access. Wet pour and surfaced paths to play equipment.  Access good. Restricted access during school hours.  Access good. Restricted access during school hours.  Flat grass area. No paths to play area.  Play equipment set within bark pits with raised timber edge. Flat space with surfaced	12-	Fair Good 4 Good	7 6 6	1	3 3 3 5	0 0 0 0 0 0 0 2	1 20 Re 2 14 Pc 2 22 Gr 2 17 Re 1 19 Re	easonable Play Value  oor Play Value  ood Play Value  easonable Play Value	context of other play areas
M/PS/LM/23/011  M/PS/LM/23/012  M/PS/LM/23/016  M/PS/LM/23/001	Hythehill Playspace  South Of Covesea Terrace  St Gerardines Primary School  Hythehill Primary School  Lintmill Housing	Lossiemouth  Lossiemouth  Lossiemouth  Lossiemouth	Other  Other  Moray Council  Moray Council	LEAP  LEAP  LEAP	5-11 0-11 5-11 5-11	range of play equipment. Overlooking limited due to orientation of housing.  Play area close to Hythehill School with range of equipment primarily for younger children. Well overlooked by neighbouring housing.  Small fenced play area located between housing. Limited range of equipment primarily for younger children.  Play area within school grounds. Access restricted during school hours.  Play area within school grounds. Access restricted during school hours.  Village play area to the rear of housing set within grassed area. Provides a good range of equipment.  Play area at village hall with range of equipment primarily aimed at younger children.  Play area within school grounds with good variety	High High High	Good condition.  Reasonable condition given age.  Reasonable condition.  Reasonable condition.  Good condition with some signs of ageing.	matting that is slightly raised from surrounding paving.  Play park is sloped. Play equipment set within wet pour. Surfaced path runs adjacent to play area but does not lead to play equipment.  Reasonable access. Wet pour and surfaced paths to play equipment.  Access good. Restricted access during school hours.  Access good. Restricted access during school hours.  Flat grass area. No paths to play area.  Play equipment set within bark pits with raised timber edge. Flat space with surfaced paths to edge of bark.	124	Fair Good 4 Good	7 6 6	1	3 3 5 3	0 0 0 0 0 0 2	1 20 Re 2 14 Pc 2 22 Gr 2 17 Re 1 19 Re	easonable Play Value  oor Play Value  ood Play Value  easonable Play Value	context of other play areas
M/PS/LM/23/011  M/PS/LM/23/012  M/PS/LM/23/015  M/PS/LM/23/001  M/PS/LT/23/001	Hythehill Playspace  South Of Covesea Terrace  St Gerardines Primary School  Hythehill Primary School  Lintmill Housing	Lossiemouth  Lossiemouth  Lossiemouth  Lintmill  Miltonduff No	Other  Moray Council  Moray Council	LEAP  LEAP  LEAP	5-11 0-11 5-11 5-11	range of play equipment. Overlooking limited due to orientation of housing.  Play area close to Hythehill School with range of equipment primarily for younger children. Well overlooked by neighbouring housing.  Small fenced play area located between housing. Limited range of equipment primarily for younger children.  Play area within school grounds. Access restricted during school hours.  Village play area to the rear of housing set within grassed area. Provides a good range of equipment.  Play area at village hall with range of equipment primarily aimed at younger children.  Play area within school	High High High	Good condition.  Reasonable condition given age.  Reasonable condition.  Reasonable condition.  Good condition with some signs of ageing.	matting that is slightly raised from surrounding paving.  Play park is sloped. Play equipment set within wet pour. Surfaced path runs adjacent to play area but does not lead to play equipment.  Reasonable access. Wet pour and surfaced paths to play equipment.  Access good. Restricted access during school hours.  Access good. Restricted access during school hours.  Flat grass area. No paths to play area.  Play equipment set within bark pits with raised timber edge. Flat space with surfaced	124	Fair Good 4 Good	7 6 6	1	3 3 5 6 6 6	0 0 0 0 0 0 2 2	1 20 Re 2 14 Pc 2 22 Gr 2 17 Re 1 19 Re 2 25 Gr	easonable Play Value  oor Play Value  ood Play Value  easonable Play Value	context of other play areas

						Small play space at rear of											
						houses. Good mix of											
						equipment. Entry via gate		Reasonable condition.	Access through grass which								Potential to make more
						between housing with no		Some equipment	was long on day of inspection.								welcoming entrance and
M/PS/MP/23/001	Marypark Playingfield	Marypark	Moray Council	LEAP	0-11	signage	Low	appears newly installed		127	Fair	6	7	7	0	2 22 Good Play Value	improve access.
									Play park on flat area with								
/ps / s / /						Small play space on edge of			grass mats. Paths runs				_	_			
M/PS/MS/23/001	Speymouth Drive	Mosstodloch	Other	LEAP	0-11	housing development.  Large play park adjacent to	Medium	Good	adjacent to play area.			6	/	5	0	1 19 Reasonable Play Value	
						village hall. Play equipment											
	Recreation Ground					set in grass in groups			Play equipment set within flat								
	Speymouth Hall					depending on age. Car			grassed area with no paths to								
M/PS/MS/23/002		Mosstodloch	Moray Council	LEAP	0-11	parking.	High	Good condition.	play equipment.	138	Good	7	8	8	1	2 26 Good Play Value	
,,, 25, 552	I TOSSEGUIGEN	- INCOSCOURCER	initial de dinament	22711	10 22	Playpark that sits on its own	6		play equipment	100	0000					20 0000 1 107 10.000	
						away from main settlement.											
						Good range of											
						equipment.Mown paths to			Mown paths to play area.								
M/PS/MU/23/001	Mulben Play Area	Mulben	Other	LEAP	0-11	play area.	Low	Good condition.	Grass around play equipment			4	6	6	0	1 17 Reasonable Play Value	
									Play equipment set wtihin								
						Play area adjacent to village	l	Play equipment worn	grass with raised timber edge.								
M/PS/NM/23/001	Newmill Playing Field	Newmill	Other	LEAP	0-11	playing field.	Medium	and faded.	No paths to play area.	131	Fair	6	6	6	0	0 18 Reasonable Play Value	
						Diamaga I											
						Play area located to the rear											
						of school and adjacent to											
						school playingfield. Well overlooked by housing and			Cat within grass with surfaced								
						fenced from road. Good		Reasonable condition	Set within grass with surfaced paths to edge of play park/								
	School Playing Field					range of equipment but		some signs of fading	playingfield. Access restricted								
M/PS/PG/23/001	, ,	Portgordon	Moray Council	LEAP	5-11	1	High	and age.	during school hours.	126	Fair	6	7	8	0	2 23 Good Play Value	
141/1 3/1 6/23/001	rortgordon	T Ortgordon	ivioraly countries	EE/ II	13 11	more minica for todalers.	111611	und uge.	during seriour riours.	120	T GII	Ŭ				25 Good Flay Value	
						Small range of play											
						equipment located within		Good condition some	Set wtihin grass or tarmac.								
						school grounds including		signs of fading and	Access restricted during school								
M/PS/PK/23/001	Portknockie Primary School	Portknockie	Moray Council	LEAP	5-11	basketball hoops.	Medium	wear.	hours.		Fair	8	7	4	0	2 21 Reasonable Play Value	
						Well overlooked play park											
						adjacent to large grass											
						playingfields and McBoyle											
						Hall. Includes a range of			Set wtihin grass with no								
						play equipment for variety			surfaced paths to play								
/ / / / /						of age ranges spaced widely		Good condtion with	equipment or dropped kerbs	40=		_	_	_			
M/PS/PK/23/002	McLeod Park Portknockie	Portknockie	Moray Council	LEAP	0-11	across play area.	Medium	signs of age and fading	. to play area from roads.	13/	Good	/	/		0	2 23 Good Play Value	
						Play area located beside											
						Rafford Village Hall and			Set wtihin grass within no								
						adjacent to playingfields.			surfaced paths to play								
M/PS/RE/23/001	Rafford Playing Field	Rafford	Moray Council	LEAP	0-11	Small range of equipment.	Medium	Reasonable condtion.	equipmetnt.	110	Fair	7	7	7	1	2 24 Good Play Value	
141/1 3/11 /23/001	itanora riaying ricia	Ranora	Ivioray council	LLAI	0 11	Small range of equipment.	iviculum	incusoriable condition.	equipment.	110	i dii	,				24 Good Flay Value	
						Play area located adjacent											
						close to tennis courts,											
						playingfield and sports											
						pavilion. Fenced from road			Some equipment set within								
						by hedging and fence to		Reasonable condtion	bark pits with rest within								
						burn. Range of equipment		with signs of age and	grass. No surfaced paths. No								
M/PS/RM/23/001	Rothiemay Playing Field	Rothiemay	Other	LEAP	0-11	for vareity of ages.	High	wearing.	pavement on adjacent road.	134	Fair	8	7	8	0	2 25 Good Play Value	
						Play equipment located											
						within school grounds.		Reasonable condtion									
						Access restricted during		with signs of age and									
M/PS/RM/23/002	Rothiemay Primary School	Rothiemay	Moray Council	LEAP	0-11	school hours.	High	wearing.	Grass and tarmac areas.		Fair	8	8	6	0	2 24 Good Play Value	
						Well equipped brightly											
						coloured play area located											
						close to well used											
						recreation ground.											
						Equipment for a wide age											
						range including		Described in the second									
						sensory/music play panels.		Recently insalled so	Wet pour surface around most								
M/DC/DC/22/004	Mackacanak Barth Bath	Dathas	Maray Carrail	NEAD	0.15	Located on good path	Lligh	excellend condtion at	equipment with agility style	4.44	Cood	_			2	27 High Plan Value	
IVI/P5/RU/23/001	Mackessack Park Rothes	Kotnes	Moray Council	NEAP	0-15	network.	High	time of inspection.	equipment set in grass.	141	Good	7	8	8	2	2 27 High Play Value	
						Small range of play			Set within tarmac playground.								
						equipment set wtihin school			Access restricted during school								
M/PS/RO/23/002	Rothes Primary School	Rothes	Moray Council	LEAP	5-11	grounds.	Medium	Reasonable condtion.	hours.		Fair	6	6	3	0	2 17 Reasonable Play Value	
, . 5/110/25/00Z			o.uy countin		12.11	10. 0440.	caiaiii	casoabic condition.				J	U	7	J.	27 Neadonable Flay Value	

						Well equipped play area to											
						rear of Brodie Castle.											
						Includes equipment for a											
						variety of ages with toddler			Acess is through Brodie Castle								
						play including sand as well			grounds with parking								
	Brodie Castle Advenuture					as zip line and climbing for			chargeable. Equipment set								
M/PS/RR/23/002	Playground	Rural	Other	LEAP	0-15	older children.	Low	Good condtion.	within bark.			7	7 7	o	1	22 Good Play Value	
																i i	
						Small play park in rural area											
						beside grass playingfield.											
						Includes small range of											
						equipment including a											
	Redstone Play Area					toddler play structure as		Old and aged	Flat grass area. No paths to								
M/PS/RR/23/003	•	Rural	Other	LEAP	0-11	well as for older children.	Low	appearance.	play area.	112	Good	6	5 6	اما	1	18 Reasonable Play Value	
101/ F 3/ 1(1/ 23/ 003	Dainaway	Iturai	Other	LLAF	0-11	well as for older children.	LOW	арреагансе.	piay area.	112	doou		3 0		-	10 Reasonable Flay Value	
						Attractive playpark											
						Attrractive playpark associated with shops and											
						-											
						café at Logie Steading.			Set wtihin flat grass field with								
						Includes a range of			play equipment located within								
						equipment with a focus on		Good well maintained	bark. Close to waymarked								
M/PS/RR/23/004	Logie Steading Play Area	Rural	Other	LEAP	0-11	agility and swinging.	Medium	condition.	walks.			7	9 6	1	2	25 Good Play Value	
						Small fenced play area to											
						rear of houses with play											
						opporutnities restricted to		Old and aged									Consider in context of other
M/PS/RR/23/005	Ternemney Houses - Knock	Rural	Moray Council	LAP	0-11	swing set.	Low	appearance.	Set within grass.	73	Poor	4	1 2	0	0	7 Poor Play Value	play opporunities.
								Generally reasonable									
						Play area to side of Spey		conditon although									
						Bay Hall with attractive		some equipment noted	1								
M/PS/RR/23/006	Spey Bay Hall	Rural	Other	LEAP	0-11	wooden play equipment.	Medium	to be broken.	Set within wet pour.	132	Fair	5	6 8	2	1	22 Good Play Value	
						Play area located within											
						school grounds. Small range			Set wtihin grass. Access								
M/PS/RR/23/007	Glenlivet Primary School	Rural	Moray Council	LEAP	5-11	of equipment.	Medium	Reasonable condition.	restricted during school hours.		Good	7	8 4	o	2	21 Reasonable Play Value	
	,		,						Ĭ							,	
						Small play area associated											
						with Roseisle woods											
						managed by Forestry and											
M/PS/RR/23/008	Roseilse Forestry Play Area	Rural	Other	LAP	5-15	Land Scotland	High	Good condition.	Equipment set within sand.	104	Good	5	8 7	ا ۱	2	26 Good Play Value	
141/1 3/111/23/000	Roselise Forestry Flay Area	Itarai	Otrici	LAI	13 13	Land Scotland	IIIBII	Equipment aged and	Equipment set within sand.	104	0000	<del></del>	,	7		20 Good Flay Value	
								worn with									
						Cmall play area at gable and											
M/DC/DD/22/000	Tanana va vila Havaina	Dl	Manau Caunail	LAD	0.11	Small play area at gable end		improvements	Laval aveface	63	D	-				7 Deer Die. Velve	Dan are an and for a constant
IVI/F3/KK/23/UU9	Tomnavoulin Housing	Rural	Moray Council	LAP	0-11	of houses.	Low	planned.	Level surface.	62	Poor	5	1 1	U	U .	7 Poor Play Value	Programmed for upgrade
						Play park in greenspace											
						overlooked by rear of											
	B					houses. Small range of											
/po /pr / /	Rathven Play Area Kirk	L				equipment. Part of larger											
M/PS/RT/23/001	Road	Rathven	Moray Council	LEAP	0-11	green space.	Medium	Reasonable condition.	Level grass surface.	100	Fair	5	6 7	0	2	20 Reasonable Play Value	
						Well overlooked village play											
						area with reasonable range		Good condtion with	Set within grass. Sloped ramp								
M/PS/TO/23/001	Tomintoul Play Area	Tomintoul	Moray Council	LEAP	0-11	of equipment.	Medium	signs of age.	down to play area.	127	Good	7	7 6	0	2	22 Good Play Value	
						Adventure play ground in											
						woodland setting. Primarily											
	Tomintoul Adventure					agility style equipment for											
M/PS/TO/23/003	Playground	Tomintoul	Other	LEAP	0-11	climbing, balancing, jumping	High	Good condition.	Set within grass.	104	Good	5	7 7	2	2	23 Good Play Value	
						Village play area beside											
						playingfields with good		Older equipment with	Equipment set within bark								
						range of play opportunties.		signs of wear and	pits. Grass surrounding within								
M/PS/UQ/23/001	Urquhart Playing Field	Urquhart	Moray Council	LEAP	0-11	Not well overlooked.	Low	fading.	no surfaced paths.	136	Fair	6	6 7	0	1	20 Reasonable Play Value	